Chichester Local Plan Review 2035

Preferred Approach – December 2018

Schedule of proposed changes to the policies map



<u>Index</u>

Proposed Settlement Boundaries

SB1 Chichester city

SB2 East Wittering & Bracklesham

SB3 North Mundham

SB4 Stockbridge

SB5 Westhampnett

Goodwood Motor Circuit and Airfield

S15 Goodwood Motor Circuit and Airfield

S16 Development within vicinity of Goodwood Motor Circuit and Airfield

Strategic Wildlife Corridors

S30a West of City Corridors

S30b East of City Corridors

Proposed Strategic Site Allocations

AL1 Land West of Chichester

AL2 Land at Shopwyke (Oving Parish)

AL3 Land East of Chichester

AL4 Land at Westhampnett/ North East Chichester

AL5 Southern Gateway

AL6 Land South-West of Chichester (Apuldram and Donnington Parishes)

AL7 Highgrove Farm, Bosham

AL12 Land North of Park Farm, Selsey

AL14 Land West of Tangmere

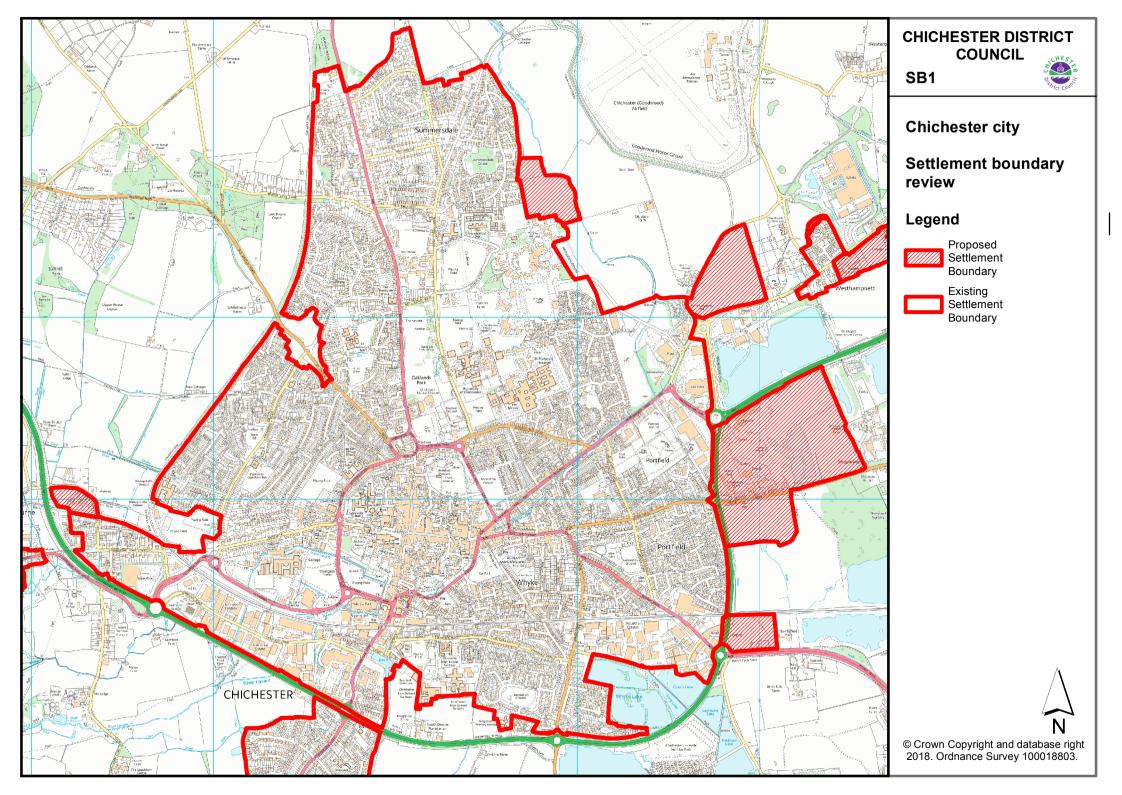
Retail

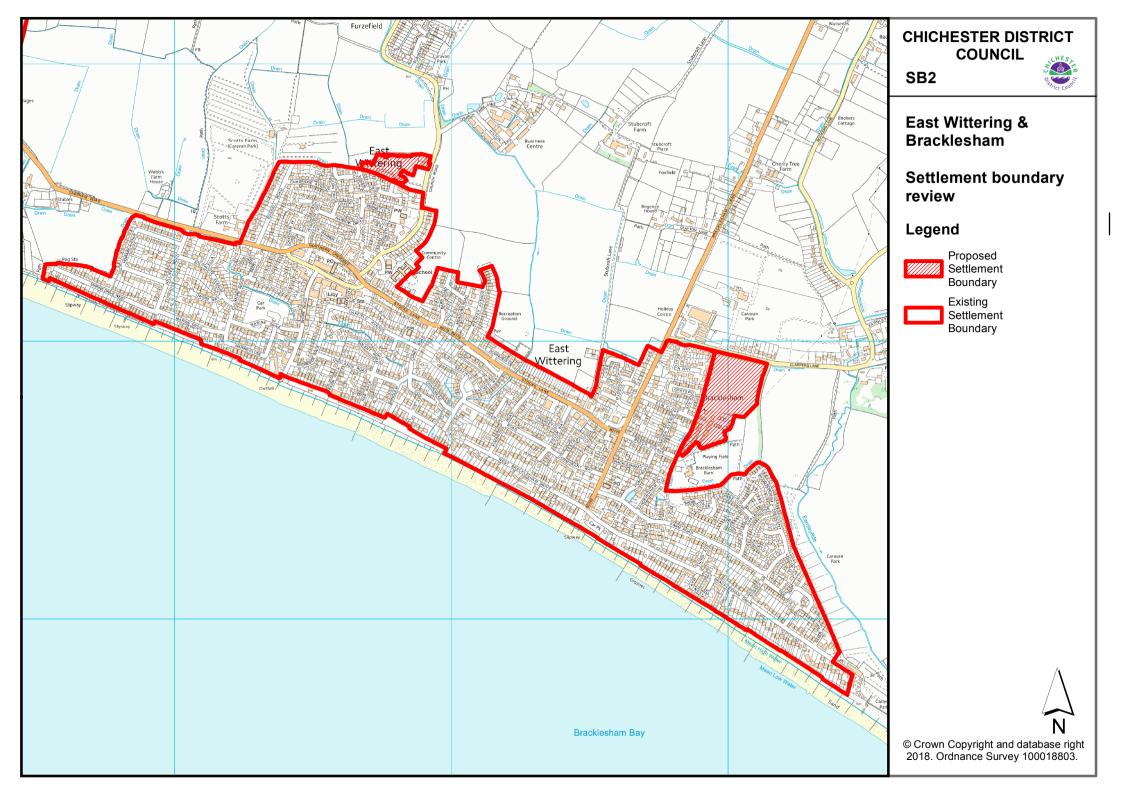
DM11a Proposed Retail Policy Areas

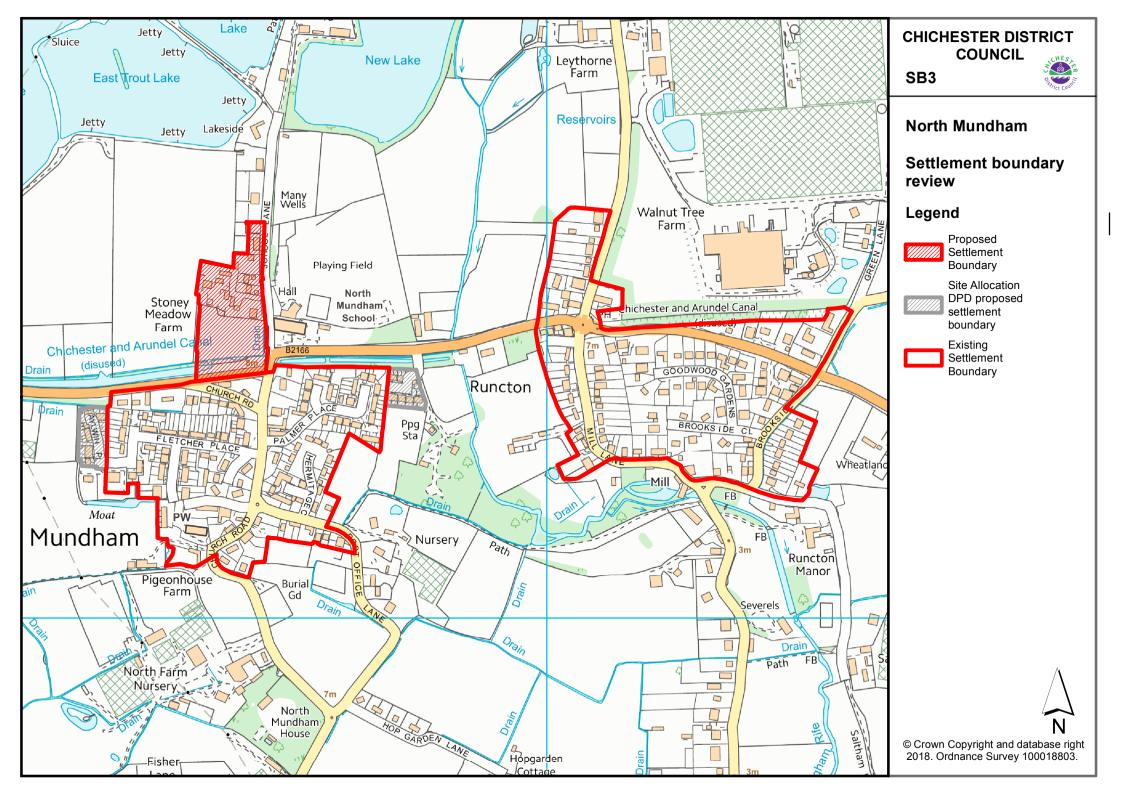
DM11b Existing Retail Policy Areas

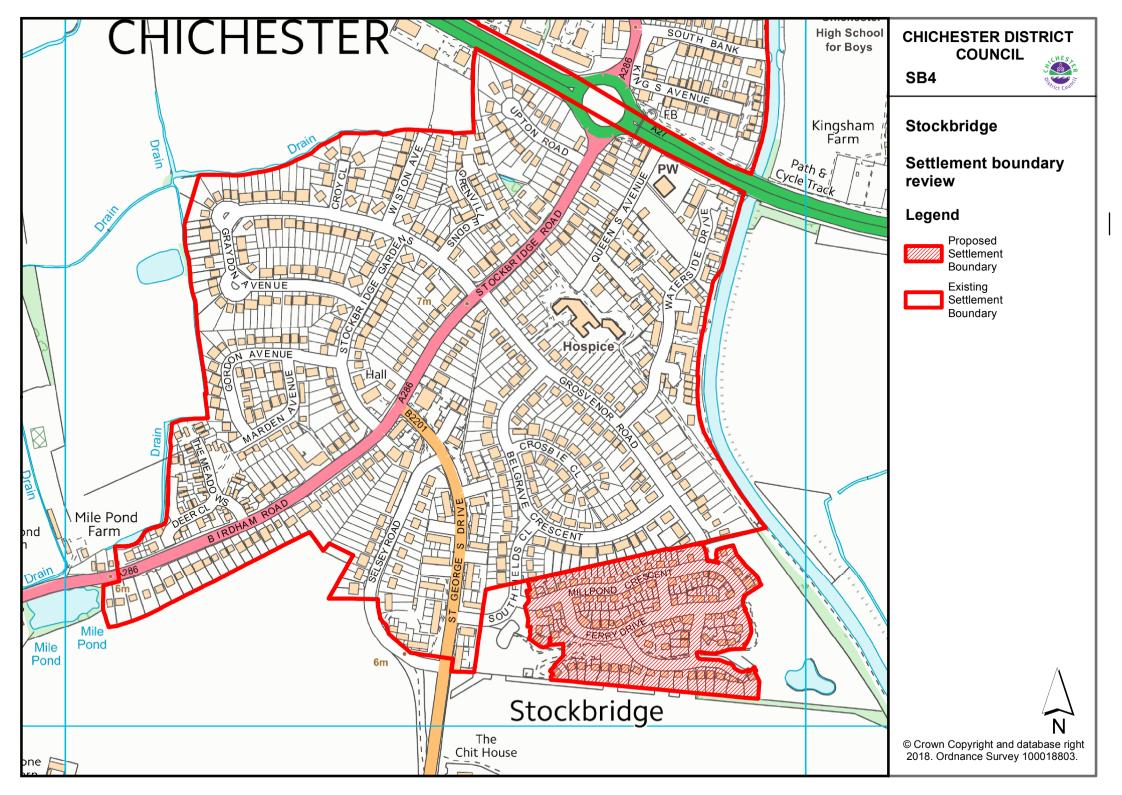
Horticultural Development Areas

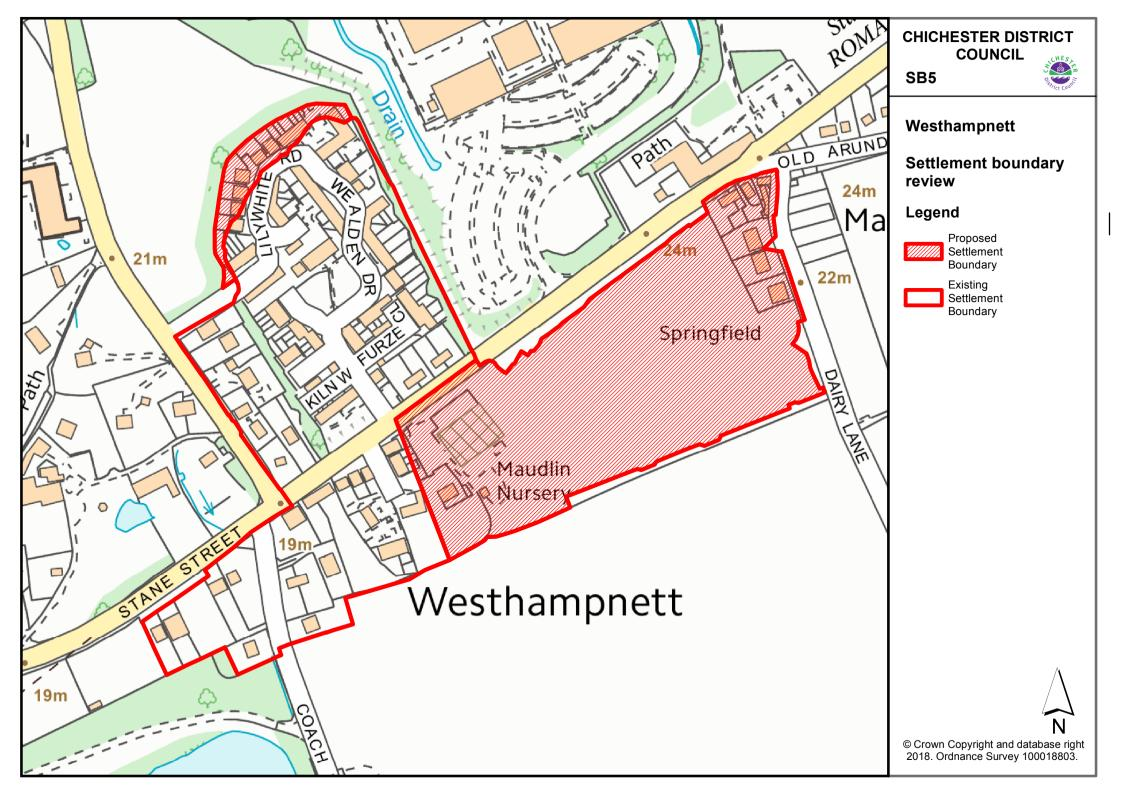
DM15 Proposed areas to be removed from Runcton Horticultural Development Area

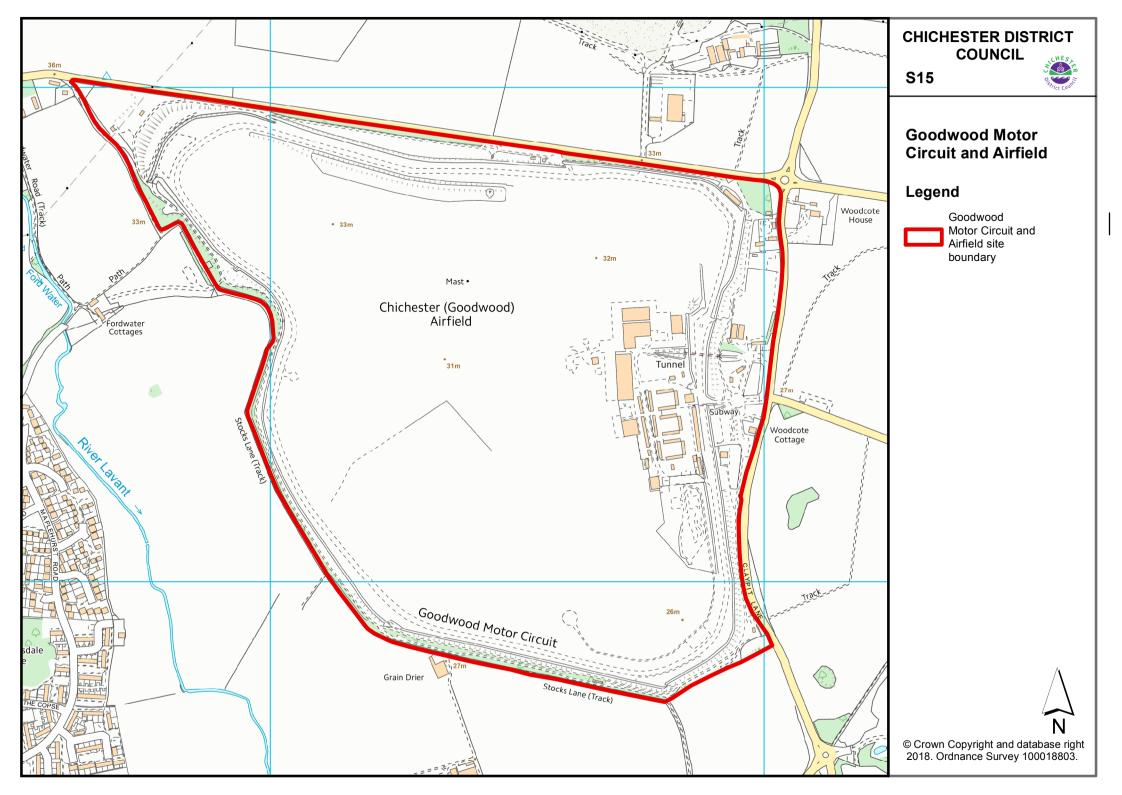


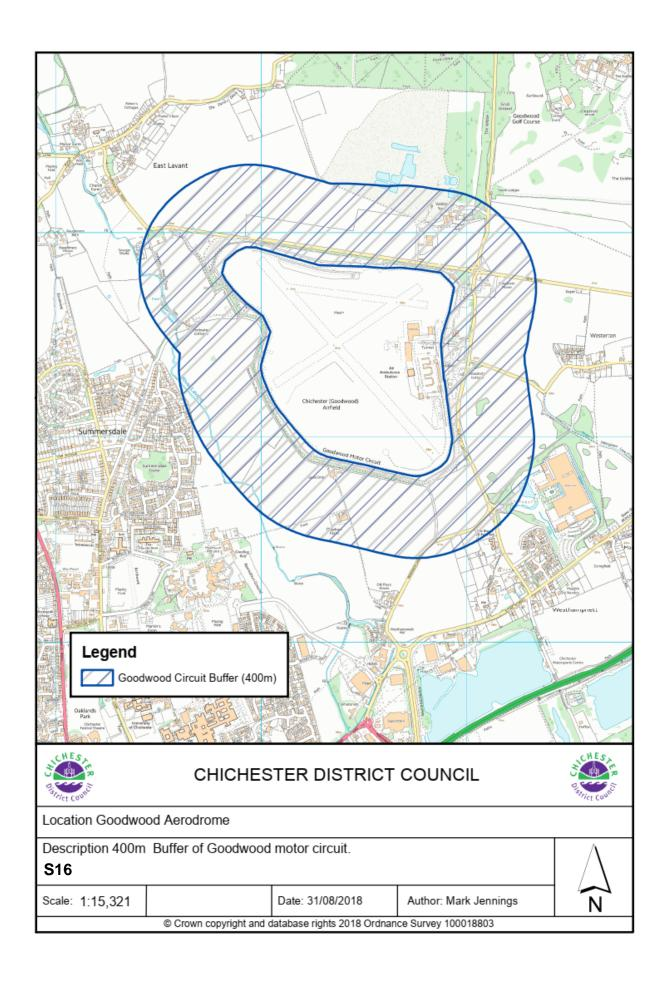


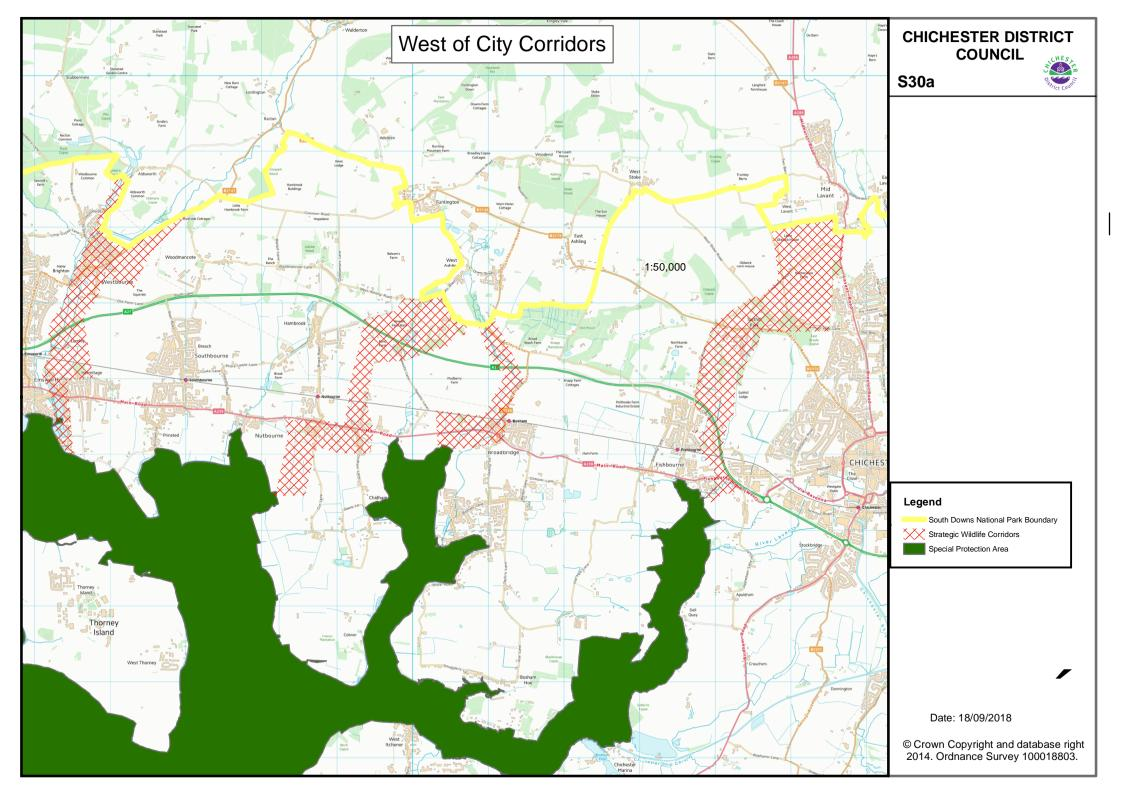


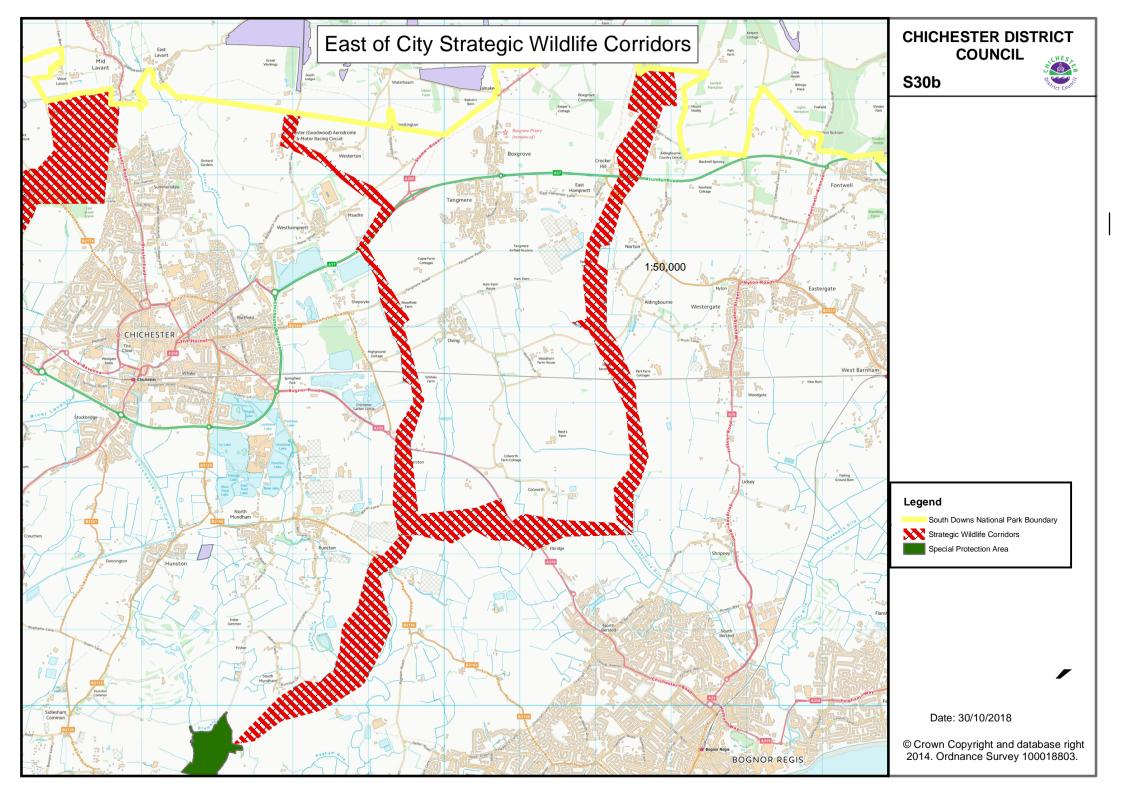


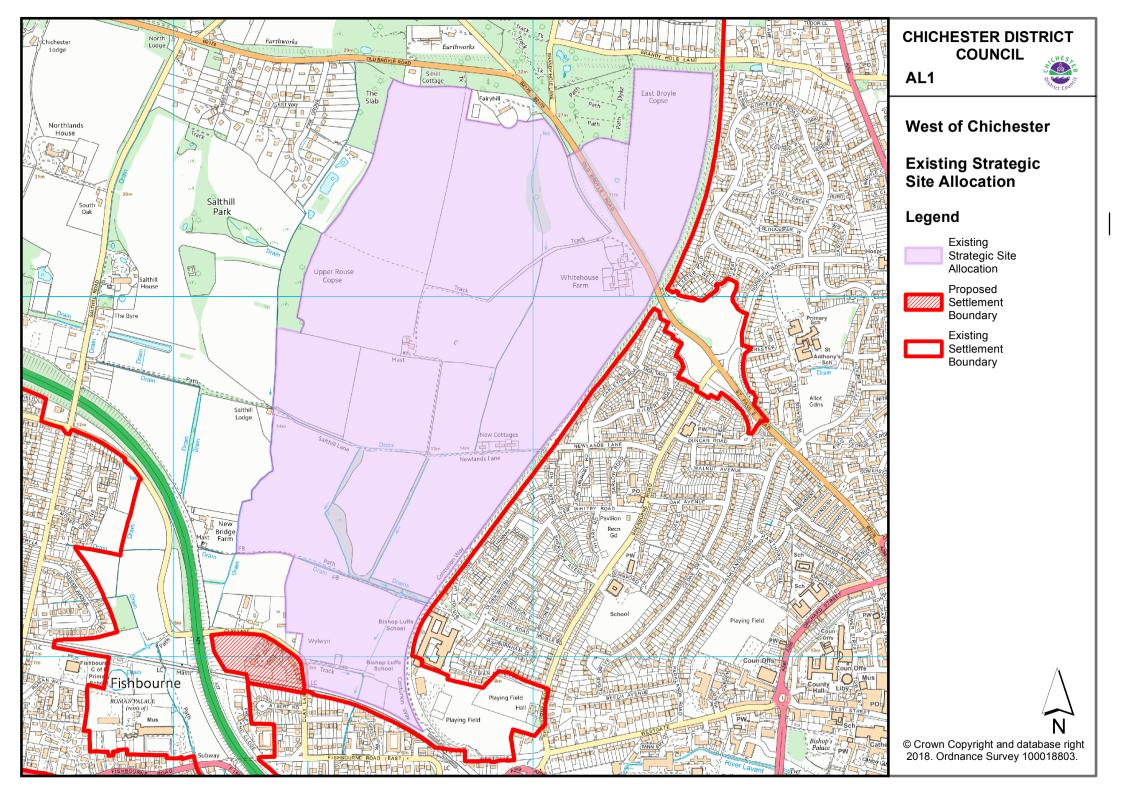


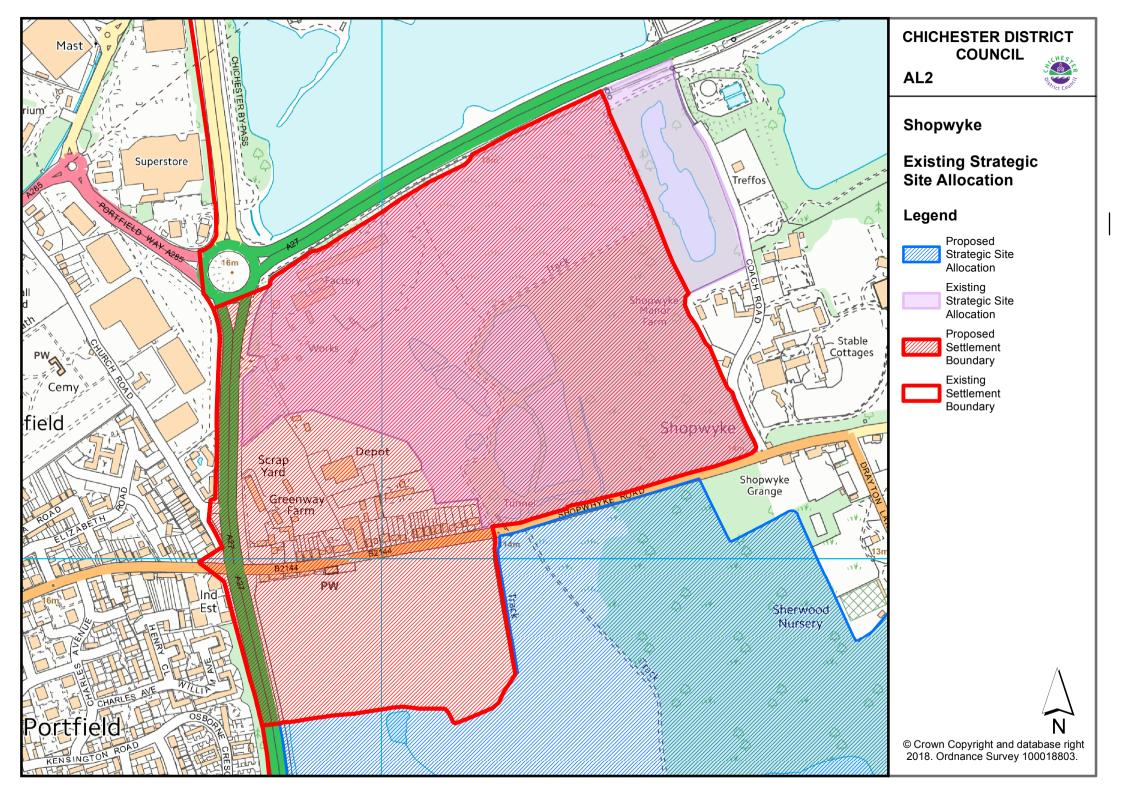


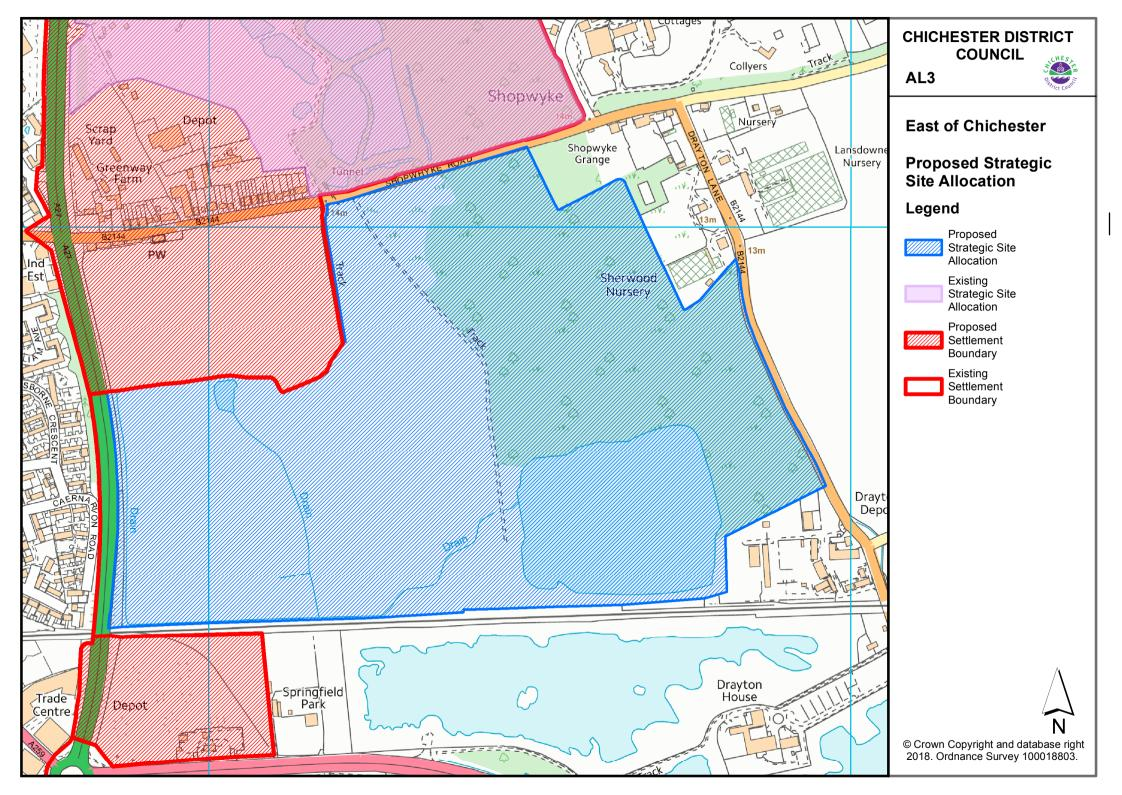


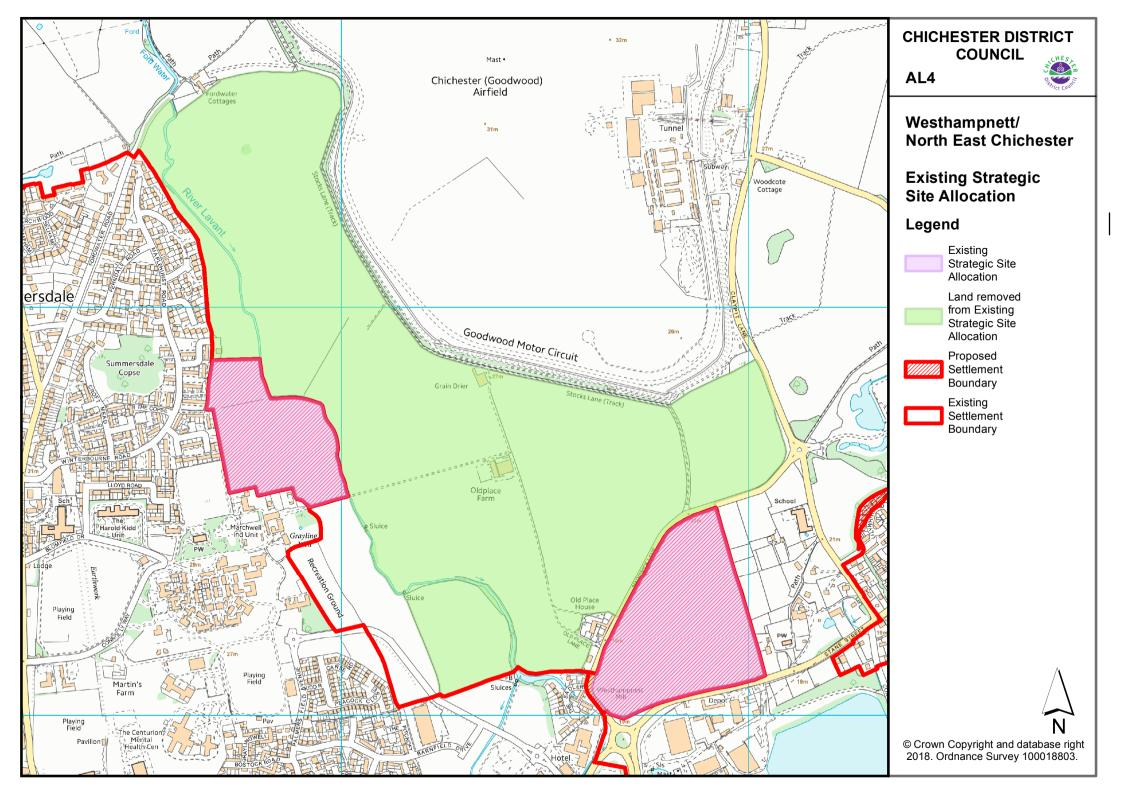


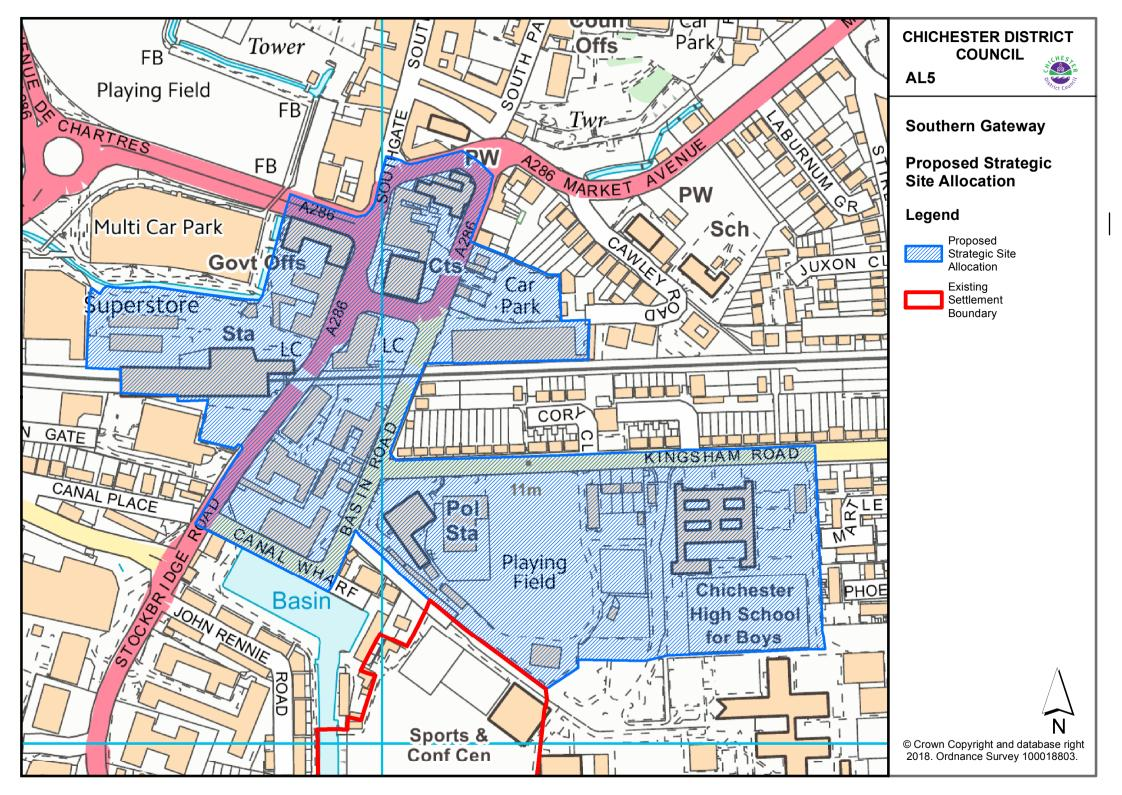


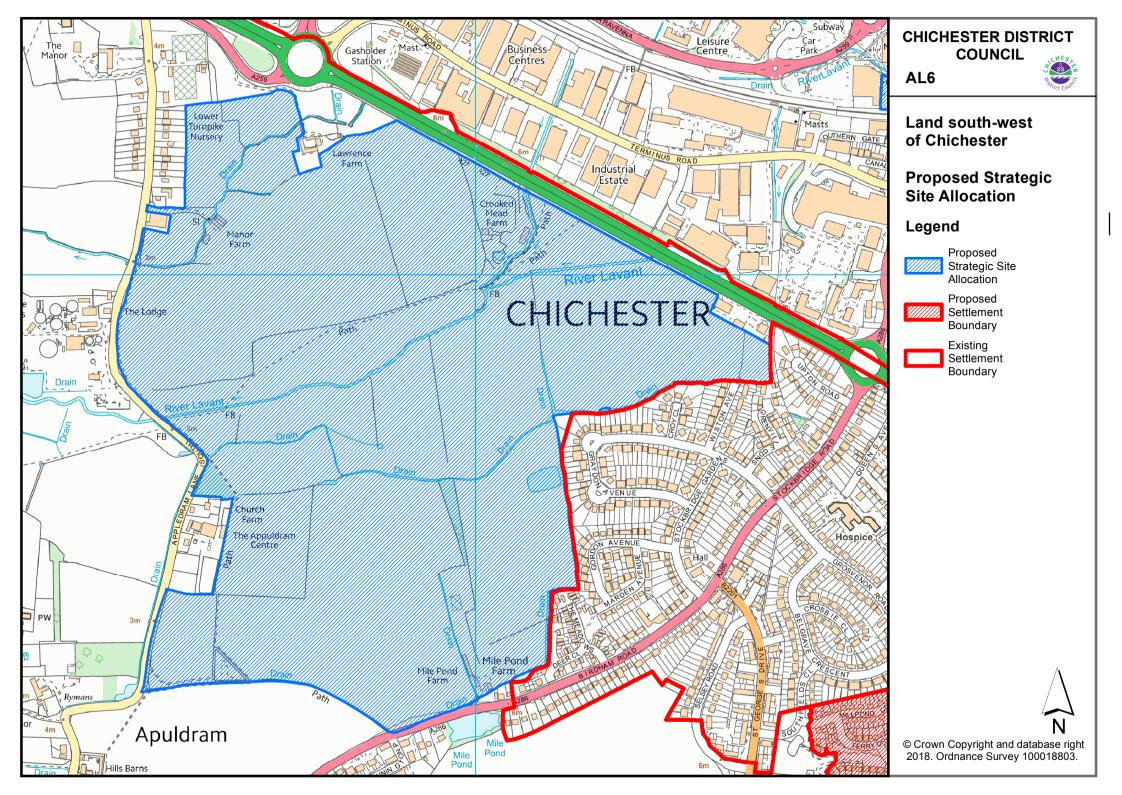


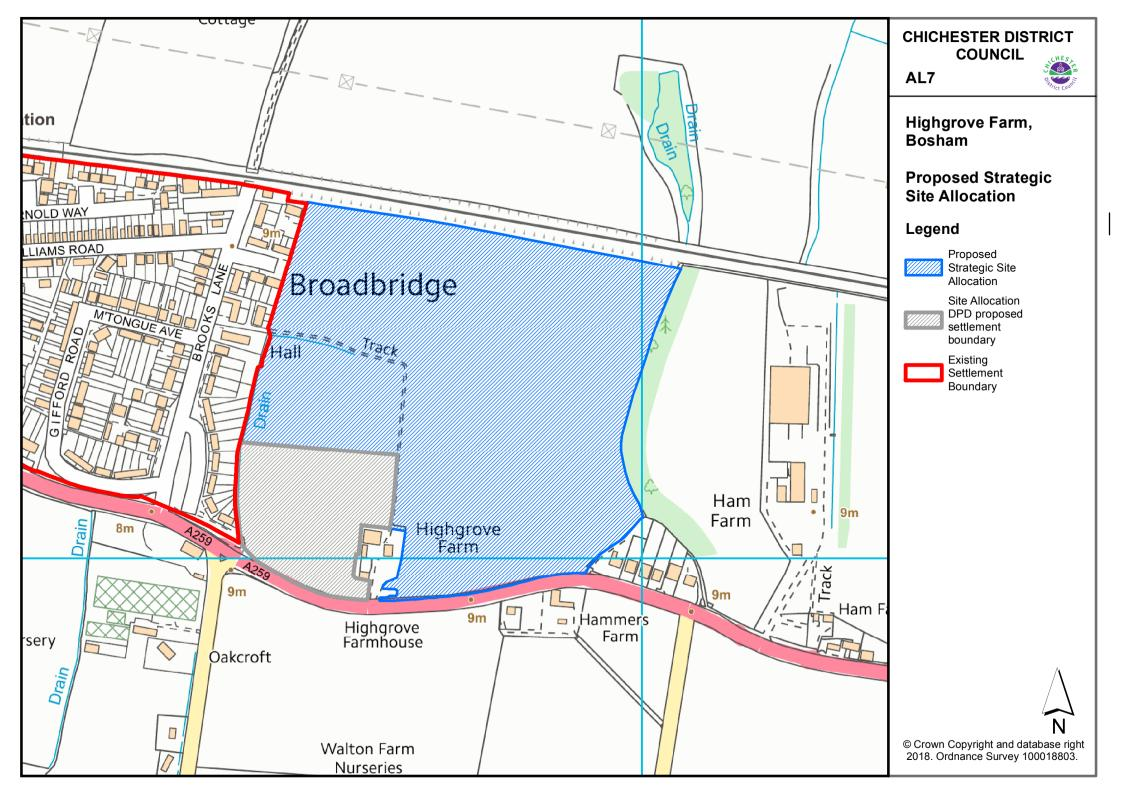


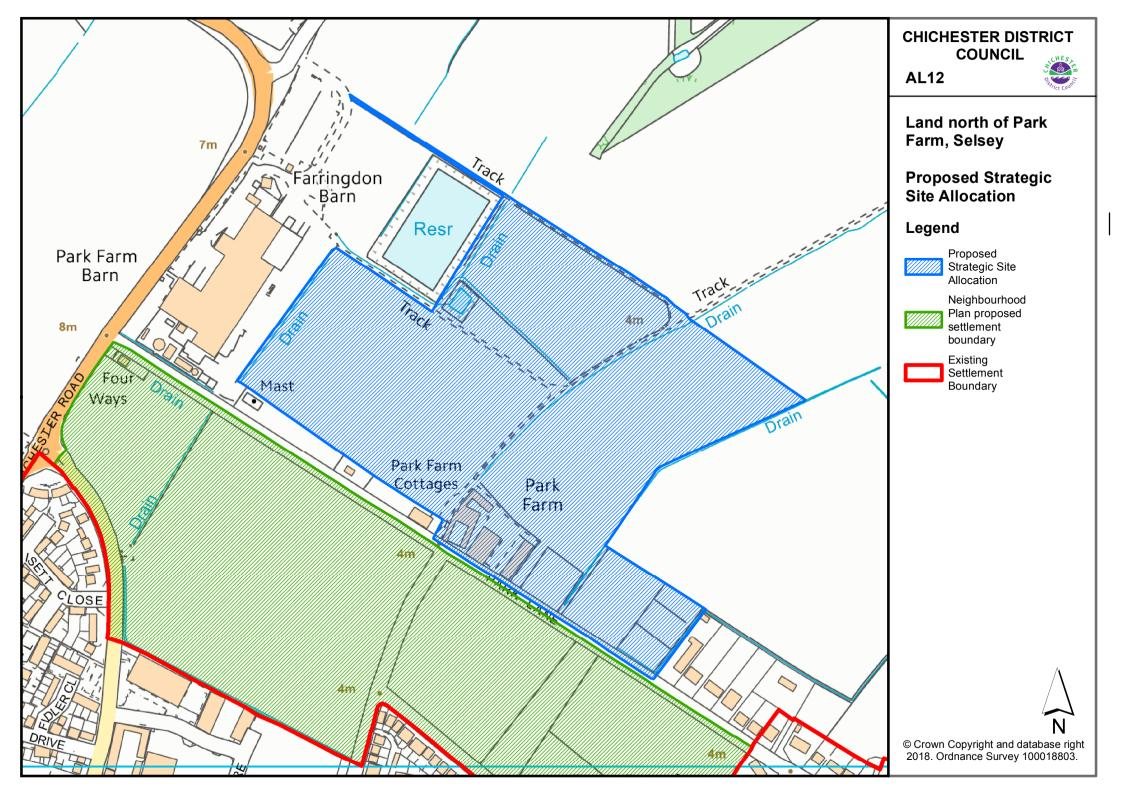


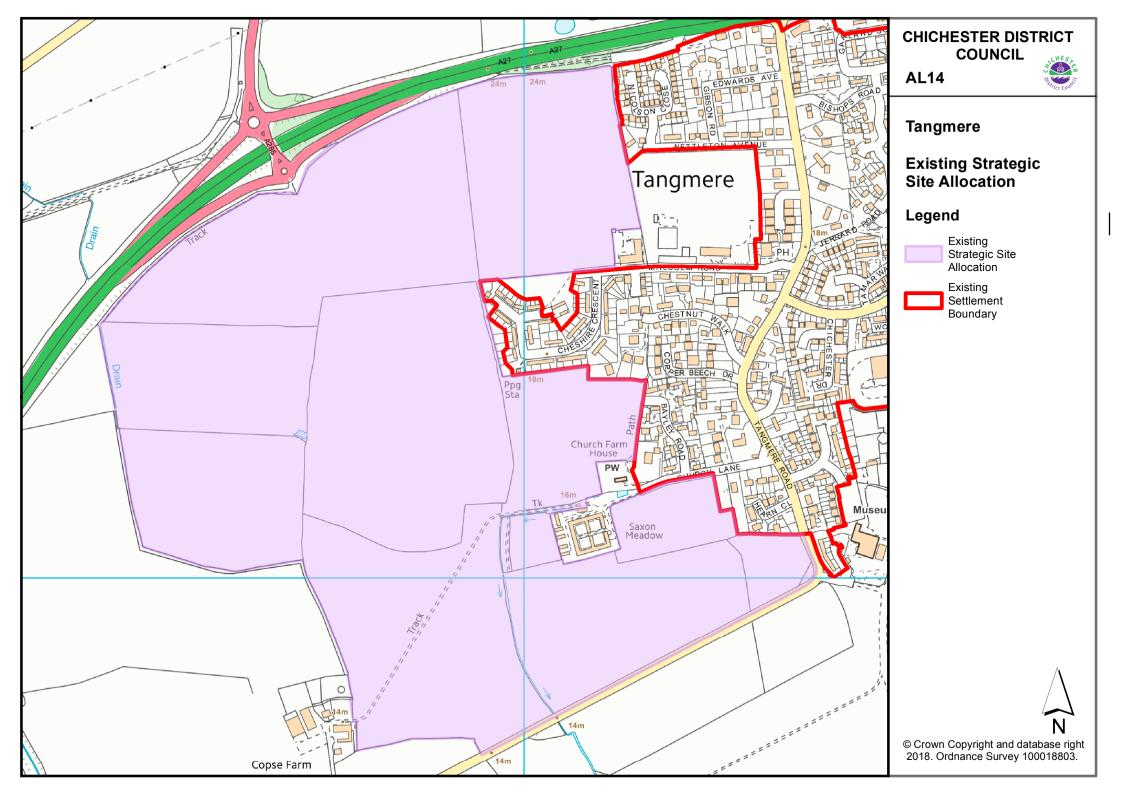


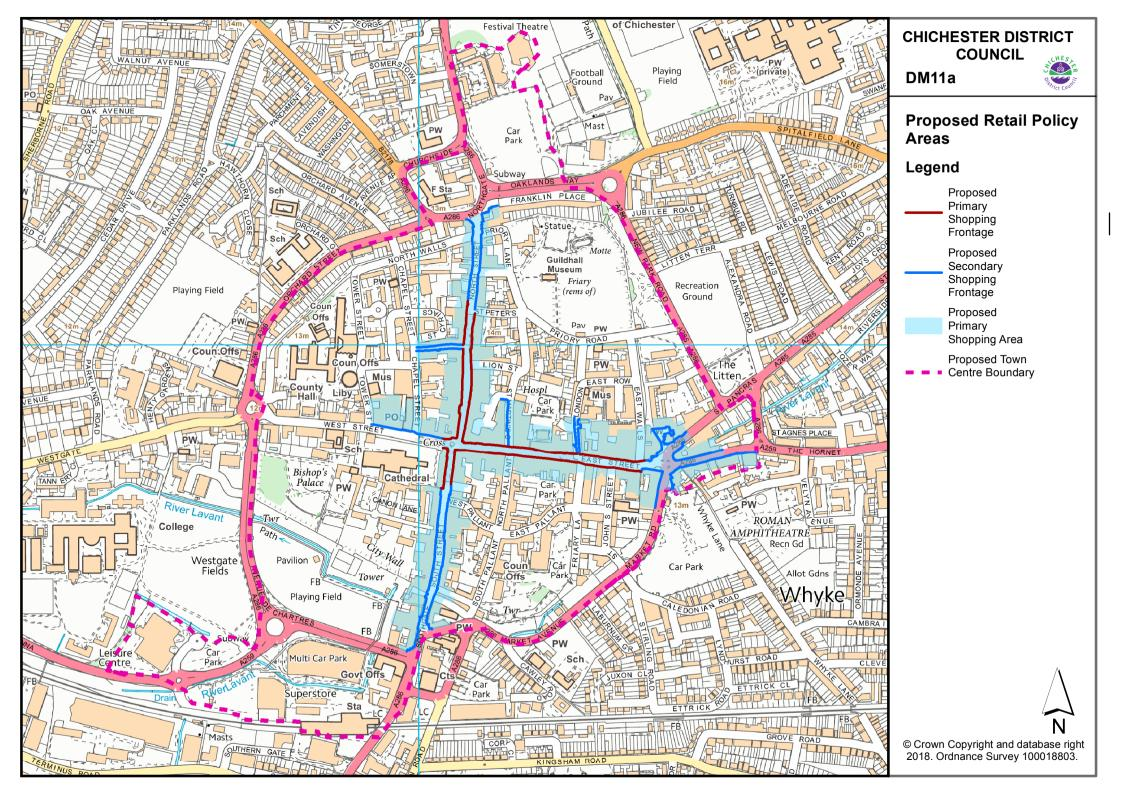


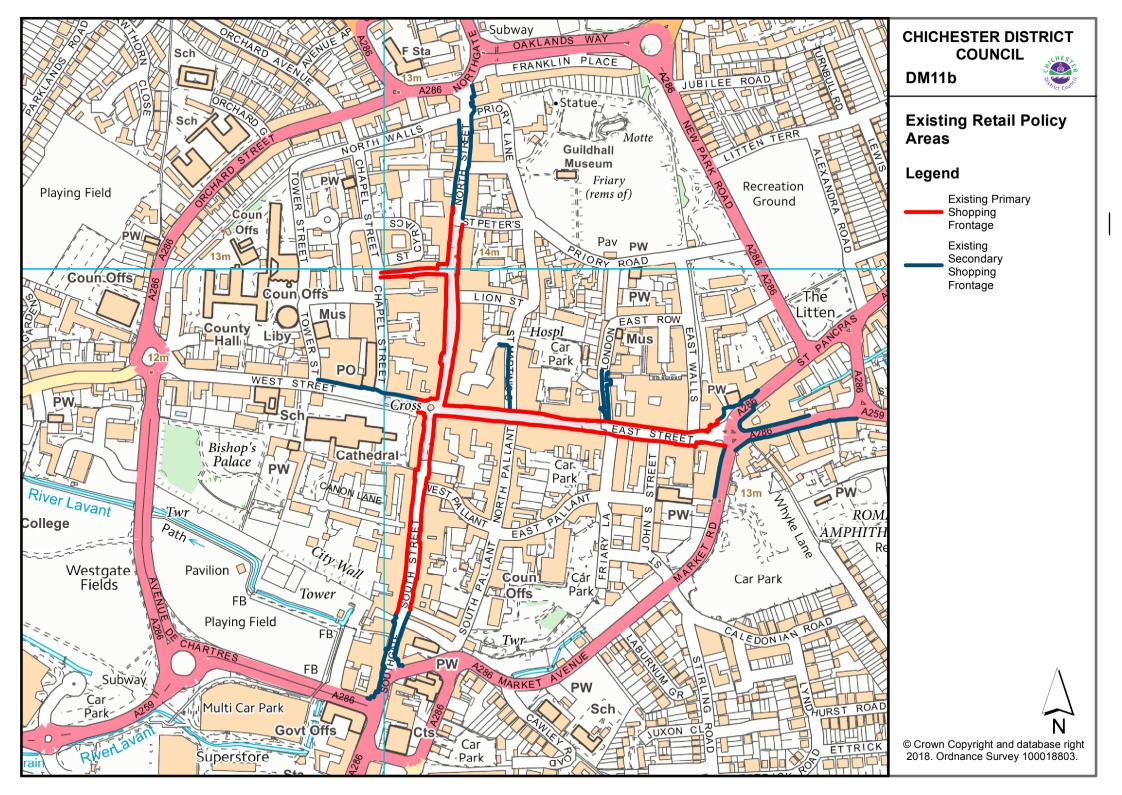


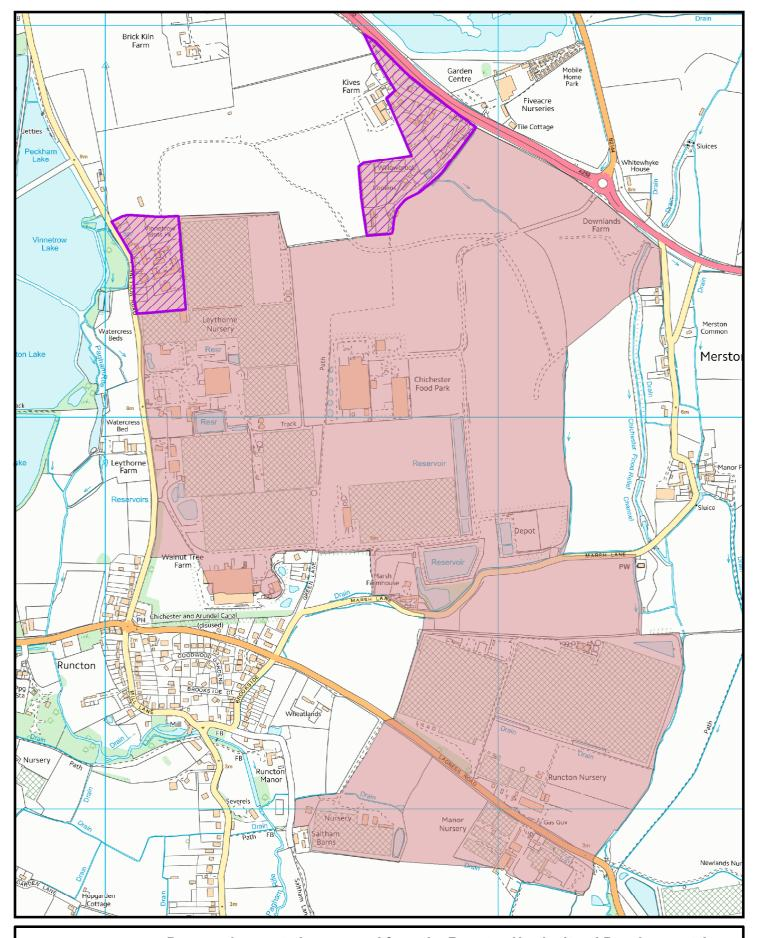












Proposed areas to be removed from the Runcton Horticultural Development Area

DM15

Legend



Proposed Deletion from HDA





© Crown copyright and database rights 2018 Ordnance Survey 100018803