

# Tangmere Strategic Development Location Compulsory Purchase Order

**Equality Impact Assessment** 

7 February 2020

Mott MacDonald 35 Newhall Street Birmingham B3 3PU United Kingdom

T +44 (0)121 234 1500 mottmac.com

Chichester District Council East Pallant House 1 East Pallant Chichester PO19

# Tangmere Strategic Development Location Compulsory Purchase Order

**Equality Impact Assessment** 

7 February 2020

### **Issue and Revision Record**

Revision	Date	Originator	Checker	<b>Approver</b>	Description
A	24 Jan 2020	Cristina Cojocaru Osman Kocini	Hannah Grounds	James Beard	Draft EqIA update
В	5 Feb 2020	Osman Kocini	Hannah Grounds	James Beard	EqIA update following client comments
С	7 Feb 2020	Hannah Grounds	Hannah Grounds	James Beard	Final EqIA update following client comments

Document reference: 416155 | A | 1

Information class: Standard

This document is issued for the party which commissioned it and for specific purposes connected with the above-captioned project only. It should not be relied upon by any other party or used for any other purpose.

We accept no responsibility for the consequences of this document being relied upon by any other party, or being used for any other purpose, or containing any error or omission which is due to an error or omission in data supplied to us by other parties.

This document contains confidential information and proprietary intellectual property. It should not be shown to other parties without consent from us and from the party which commissioned it.

# **Contents**

1	Introduction	1
2	Tangmere Strategic Development Location: redevelopment context	5
3	Area profile	13
4	Impact assessment	19
5	Conclusions and action plan	28
Appe	endices	32
A.	Bibliography	33
B.	Demographic mapping	35
Table Table Table Table Table Table	es 2.3.1: Population by age group 2.3.2: Population by disability 2.3.3: Population by birth and fertility rates 2.3.4: Population by race and ethnicity 2.3.5: Population by religion and belief 2.3.6: Population by sex 2.3.7: Employment rate of population 2.3.8: Summary of demographic groups	13 14 14 15 16 16 17
Table Table	e 4.1: Impact assessment e 5.1: Summary of potential impacts, mitigations and recommendations e 5.2: Action Plan	19 28 30
Figu	res	
Figure Figure Figure Figure	e 1.1: Article 149 of the Equality Act 2010: The Public Sector Equality Duty e 2.1: Tangmere Strategic Development Location red line boundary e 2.2: Community resources in Tangmere e 5.1: Proportion of total population aged 0-15 e 5.2: Proportion of total population aged 16-24 e 5.3: Proportion of total population aged 65 and over	1 5 6 35 36 37

Figure 5.4: Proportion of total residents with a long-term health problem or disability	38
Figure 5.5: Proportion of total residents who are from a Black, Asian or minority ethnic	
(BAME) background	39

#### 1

### 1 Introduction

#### 1.1 Overview

This report presents the findings of the Equality Impact Assessment (EqIA) for the making of the Chichester District Council (Tangmere) Compulsory Purchase Order 2020. The Compulsory Purchase Order (CPO) is a key tool in the delivery of housing and other development upon land at Tangmere, referred to within the Chichester District Council's ('the Council') Local Plan as the Tangmere Strategic Development Location (TSDL).

The report sets out a summary of the background of the TSDL, the requirements of the Equality Act 2010 ('Equality Act'), and the potential impacts of the TSDL on people with characteristics protected under the Equality Act.

The EqIA presents a comprehensive view of potential effects of the CPO for the TSDL and explores strategies which may help to mitigate any adverse effects of development, using suitable literature. It is intended to analyse the effects of the development to a level proportionate to the associated activities.

The assessment is focussed on the actual and potential impacts (both positive and negative) arising from the development, likely to be experienced by people in light of their protected characteristics. The report sets out the measures put in place by the Council and provides recommendations on how any remaining impacts can be managed or mitigated.

#### 1.2 The Equality Impact Assessment

The EqIA has been undertaken in support of the Council's obligations under UK equality legislation, and in particular the Equality Act. The Act sets out a Public Sector Equality Duty (PSED), at section 149, and is set out in the Figure below.

#### Figure 1.1: Article 149 of the Equality Act 2010: The Public Sector Equality Duty

- (1) A public authority must, in the exercise of its functions, have due regard to the need to
- (a) eliminate discrimination, harassment, victimisation and any other conduct that is prohibited by or under this Act;
- (b) advance equality of opportunity between persons who share a relevant protected characteristics and persons who do not share it.
- (2) A person who is not a public authority but who exercises public functions must, in the exercise of those functions, have due regard to the matters mentioned in subsection (1).
- (3) Having due regard to the need to advance equality of opportunity between persons who share a relevant protected characteristic and persons who do not share it involves having due regard, in particular, to the need to –
- (a) remove or minimise disadvantages suffered by persons who share a relevant protected characteristic that are connected to that characteristic;
- (b) take steps to meet the needs of persons who share a relevant protected characteristic that are different form the needs of persons who do not share it;
- (c) encourage persons who share a relevant protected characteristic to participate in public life or in any other activity in which participation by such persons is disproportionately low.

Source: Equality Act, 2010

The PSED is intended to support good decision-making – it encourages public bodies such as the Council to understand how different people will be affected by their activities. This helps to ensure policies and services are appropriate and accessible to all and meet different people's needs. The Council must have due regard to the aims of the PSED throughout the decision-making process for the redevelopment of the site. The process used to do this must take account of the protected characteristics which are identified below in the section 1.2.2.

#### 1.2.1 Assessing equality effects

While the PSED does not specify a particular process for considering the likely effects of policies, programmes and projects on different sections of society for public authorities to follow, this process is usually undertaken through some form of equality analysis. This can include EqIA.

By understanding the effect of their activities on different people, and how inclusive delivery can support and open up opportunities, public bodies can be more efficient and effective.

#### 1.2.2 Protected characteristics

This document provides an analysis of the likely or actual effects of policies or proposals on social groups with the following protected characteristics (as defined by the Equality Act):

Protected characteristic	Equality and Human Rights Commission (EHRC) definition
Age	A person belonging to a particular age (for example 32-year olds) or range of ages (for example 18 to 30-year olds).
Disability	A person has a disability if they have a physical or mental impairment which has a substantial and long-term adverse effect on that person's ability to carry out normal day-to-day activities.
Gender reassignment	The process of transitioning from one gender to another.
Marriage and civil partnership	Marriage is a union between a man and a woman or between a same-sex couple.  Couples can also have their relationships legally recognised as 'civil partnerships'. Civil partners must not be treated less favourably than married couples (except where permitted by the Equality Act).
Pregnancy and maternity	Pregnancy is the condition of being pregnant or expecting a baby. Maternity refers to the period after the birth and is linked to maternity leave in the employment context. In the non-work context, protection against maternity discrimination is for 26 weeks after giving birth, and this includes treating a woman unfavourably because she is breastfeeding.
Race	Refers to the protected characteristic of race. It refers to a group of people defined by their race, colour, and nationality (including citizenship) ethnic or national origins.
Religion and belief	Religion has the meaning usually given to it, but belief includes religious and philosophical beliefs including lack of belief (such as Atheism). Generally, a belief should affect someone's life choices or the way they live for it to be included in the definition.
Sex	A man, woman or non-binary person.
Sexual orientation	Whether a person's sexual attraction is towards their own sex, the opposite sex or to both sexes.

The analysis determines the likely or actual effects of policies or proposals on social groups by:

- Assessing whether one or more of these groups could experience disproportionate effects (over and above the effects likely to be experienced by the rest of the population) as a result of the proposal development.
- Identifying opportunities to promote equality more effectively.

 Developing ways in which any disproportionate negative impacts could be removed or mitigated to prevent any unlawful discrimination and minimise inequality of outcomes.

#### 1.3 Approach

#### 1.3.1 Overall approach to the EqIA

The approach to this EqIA employs parts of the bespoke Mott MacDonald INCLUDE toolkit, which sets out the following steps:

Understanding the project
Analysis of the proposals for the TSDL, the plans for CPO and any activity intended to manage

impacts by the Council.

Evidence, distribution and proportionality.
Review of available demographic data and other published evidence to establish the likely scope and nature of equality impacts.

Impact assessment.
Understanding the extent and scale of any impacts arising, taking mitigation measures into account.

Action planning.
Drawing conclusions and identifying opportunities and further actions to manage and mitigate and impacts.

#### 1.3.2 Tasks undertaken

Within the steps above, the following tasks were undertaken to deliver the assessment:

#### 1.3.2.1 Understanding the project

Review of redevelopment proposals: A review of the documents associated with the development of Tangmere CPO including Chichester Local Plan 2014-2029, the Masterplan and planning background to the scheme, previous phases of Equalities Assessments undertaken by the Council in 2013 and 2018.

In terms of consultation, evidence reviewed includes the local Consultation Action Plan, the Council's pre-submission Neighbourhood Plan letter, consultation responses in the Tangmere Neighbourhood Plan, stakeholder feedback on the 'Local Plan Review: Preferred Approach', community feedback from masterplan drop-in sessions and community feedback from public consultation events.

The website of the Council's development partner, Countryside Properties (UK) Ltd ('Countryside'), has also been reviewed to crosscheck the scheme descriptions and the timeline of contractual developments.

#### 1.3.2.2 Evidence, distribution and proportionality

Desk-based evidence and literature review: In order to better understand the potential impacts arising from the TSDL and CPO, and to help to identify possible mitigations and opportunities associated with the project, relevant published literature from governmental, academic and third sector sources were reviewed. This allowed for the characterisation of potential risks and impacts typically associated with housing developments, to understand whether they apply in this instance.

Demographic analysis of the site and surrounding area: A social and demographic profile of the local area around the TSDL site was collated and compared with wider social and demographic data to understand the context of the area.

#### 1.3.2.3 Impact assessment

Assessment of potential effects: Potential impacts were identified and assessed using the research undertaken in the stages above. Assessment of impacts was undertaken in the light of sensitivity of the affected parties to the TSDL and CPO. Both adverse and beneficial impacts were identified in the context of any mitigation measures implemented or proposed by the Council.

#### 1.3.2.4 Action planning

Making recommendations: Based on the impacts identified, a series of conclusions and further recommendations were developed, to help manage CPO process, the TSDL and the impacts identified in the local area.

#### 1.4 Approach to identifying impacts

#### 1.4.1 Differential impacts

Differential impacts occur where people with protected characteristics are likely to be affected in a different way to other members of the general population. This may be because groups have specific needs or are more susceptible to the impact due to their protected characteristics. These impacts are not dependent on the number of people affected.

The desk-based research stages of the analysis are used to explore the potential impact of the CPO and TSDL. The output of this work identifies those protected characteristic groups that are likely to experience impacts arising from the CPO and TSDL and explains why.

#### 1.4.2 Disproportionate impacts

Disproportionate impacts occur where there is likely to be a comparatively greater effect on people from a particular protected characteristic group than on other members of the general population. Disproportionate effects may occur if the affected community comprises of a higher than average proportion of people with a particular protected characteristic, or because people from a particular protected characteristic group are the primary users of an affected resource.

Identifying disproportionate impacts involves determining the demographic composition of the area where impacts are expected to arise; this work identifies the numbers and proportions of people from protected characteristic groups around Tangmere, Chichester and the South East region.

# 2 Tangmere Strategic Development Location: redevelopment context

#### 2.1 Overview

The 76.3ha TSDL is located to the immediate west of the village of Tangmere. The site is greenfield in nature, separated into fields and currently used for agricultural purposes (primarily the growing of crops). There is no physical infrastructure present on the TSDL. The extent of the site is defined by the red line boundary (RLB) as shown in Figure 2.1 below.

Tangmere is a village located to the east of Chichester, within Chichester District Council's administrative boundary, in the South East of England. Several community resources are located in Tangmere, to the east of the TSDL site, including a children's nursery, church, dentist, health centre, primary school and a public hall. The location of these resources is shown in Figure 2.2.

College Consider Training Comment of Training Consider College College

Figure 2.1: Tangmere Strategic Development Location red line boundary

Source: Mott MacDonald, 2020

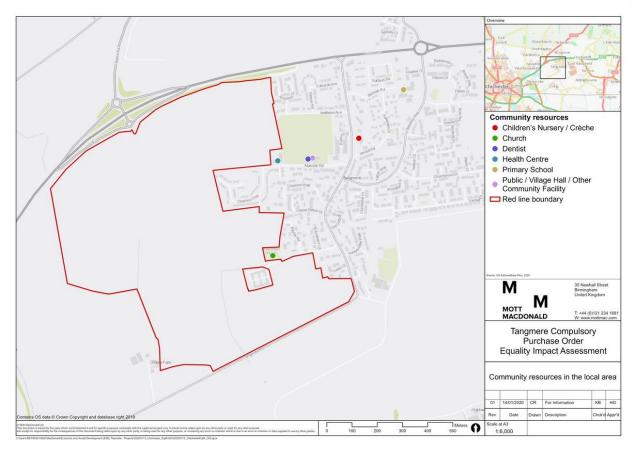


Figure 2.2: Community resources in Tangmere

Source: Mott MacDonald, 2020

The Chichester Local Plan<sup>1</sup>, adopted in 2015, sets out the key policies for the enhancement of the local community through the development of new homes, workspaces and improved transport connection. The key policies that relate to Tangmere are set out below.

- Policy 2 (Development Strategy and Settlement Hierarchy) of the Local Plan identifies
   Tangmere as being capable of accommodating further sustainable growth to enhance and
   develop its role as a settlement hub.
- **Policy 4 (Housing Provision)** states that strategic development locations are allocated in the Local Plan to accommodate 3,250 homes over the local plan period.
- The TSDL is identified within Local Plan Policy 18 for the delivery of 1,000 homes and associated infrastructure including a school, open space and community facilities.
- Policy 7 ('Masterplanning Strategic Development') confirms that development of strategic locations identified in the Local Plan (including the TSDL) will be planned through a comprehensive masterplanning process, which will involve the active participation and input of the relevant stakeholders.

Ohichester District Council (2015) 'Chichester Local Plan: Key Policies 2014-2029'. Available at: <a href="https://www.chichester.gov.uk/CHttpHandler.ashx?id=24759&p=0">https://www.chichester.gov.uk/CHttpHandler.ashx?id=24759&p=0</a>

The Local Plan identifies Tangmere as a 'settlement hub' – a local centre that will provide a reasonable range of employment, retail, social and community facilities that serve the community and local catchment areas. The Tangmere Neighbourhood Plan², which was made in 2016, also sets out a future vision for the village and the necessary policies to achieve this. Delivery of the TSDL forms one of the key objectives of both the Chichester Local Plan and Tangmere Neighbourhood Plan, and demonstrates Tangmere's role in improving housing provision and the community enhancement. The Council's emerging Local Plan proposes to increase the number of dwellings on the TSDL from 1,000 to 1,300. In order to facilitate delivery on the site, the Council has decided to bring forward the comprehensive development of the TSDL. Through a competitive tender process, in February 2019 Countryside was appointed as the Council's development partner to help facilitate the residential-led development of the TSDL.

Delivery of the TSDL supports the aspiration of Tangmere Neighbourhood Plan for a 'One Village' concept, using the following components to achieve this:

- A mixed-use 'Village Main Street' (approx. 0.5ha) will comprise up to 1,000 sqm of units suited to retail and business use.
- Up to 1,300 dwellings, 30% (390 dwellings) of which will be affordable<sup>3</sup>.
- A two-form entry primary school including early years provision. The school site will also
  include additional land to be safeguarded for the potential future expansion to three forms of
  entry.
- Multi-modal access from Tangmere Road at the south of the TSDL and the A27 gradeseparated junction at the north of the TSDL.
- Multi-functional public open space and green infrastructure: including approximately 26.5
  hectares of public open space (including amenity and open space), 1.9ha of formal sports
  provision, 2.1ha of allotments and 0.8ha of community orchard.
- A network of pedestrian and cycle links, including off-site cycleway improvements.
- Community centre improvements: two options exist at this stage to deliver an expansion of the existing community centre in Tangmere, or provide a new centre elsewhere (to be determined through planning application process). Facilities in the centre may include community rooms, café, indoor sports facilities and library provision.

#### 2.2 Background to the CPO

Section 226(1)(a) of the Town and Country Planning Act 1990 authorises a local authority to exercise its compulsory purchase powers if it considers that acquiring the land in question will facilitate the carrying out of development, redevelopment, or improvement on, or in relation to, the land being acquired, and it is not certain that they will be able to acquire it by agreement.<sup>4</sup>

Additionally, a local authority must not exercise the power under section 226(1)(a) of the 1990 Act unless they think that the development, re-development or improvement is likely to contribute to the achievement of any one or more of the following objectives:

<sup>&</sup>lt;sup>2</sup> Tangmere Parish Council (2016) 'Tangmere Neighbourhood Plan 2014-2029'. Available at: www.chichester.gov.uk/CHttpHandler.ashx?id=26728&p=0

<sup>&</sup>lt;sup>3</sup> 30% affordable housing make up is split 60:40 between affordable rent and intermediate (in line with the Tangmere Neighbourhood Plan) equating to 234 affordable rent homes and 156 intermediate homes. Affordable housing mix will be fixed as part of outline planning application.

<sup>&</sup>lt;sup>4</sup> Ministry of Housing, Communities & Local Government (2019) Guidance on Compulsory purchase process and The Crichel Down Rules

- the promotion or improvement of the economic well-being of their area;
- the promotion or improvement of the social well-being of their area;
- the promotion or improvement of the environmental well-being of their area.

The Chichester Local Plan makes provision for the Council to deliver a total of 7,388 homes between 2012 and 2029, with 3,250 dwellings are to be provided at Strategic Development Locations (SDLs). Reflecting on the larger housing development in the Local Plan, delivery of the TSDL is essential in ensuring that there is no shortfall in meeting the regional and wider housing target set out in the Local Plan. The TSDL is the second largest allocation in the Local Plan, accounting for approximately 14% of the housing need for the Local Plan area. The Council believes that the TSDL development will benefit the administrative area in terms of local and regional socio-economic development, and will therefore exercise its CPO right if this is necessary. As a result, those that currently own the greenfield land that comprises the TSDL site may be subject to the Council's CPO powers.

#### 2.3 The Council and its development partner's commitments

Countryside have maintained regular contact with the landowners and their respective representatives, seeking to negotiate private treaties in order to acquire interests, or to reach an agreement which establishes the basis on which a future transaction will be undertaken to avoid the need for the CPO. Currently, no agreement has been made with landowners regarding the voluntary acquisition of their land interests.

Alongside these private treaty negotiations, the contact and communication made by Countryside with landowners and their representatives includes the following:

- Countryside has kept all of the landowners and their representatives fully updated throughout the planning process to date. It has regularly met with the landowners and their representatives as part of the ongoing negotiations in relation to land assembly. Meetings have been used to inform landowners of any updates to the CPO or wider development plans, and to respond to any queries that may arise.
- The landowners have been specifically invited to each of the public consultation events held, with representatives of all principal landowners attending the public exhibition in September 2019.
- Where specific comments have been received from landowners on the TSDL, Countryside
  have sought to address these wherever possible in the same way as all other stakeholders,
  taking account of the detailed technical assessments and overarching need for
  comprehensive redevelopment of the TSDL site.

#### 2.4 Stakeholder Engagement

To date, stakeholder engagement has been undertaken for both the preparation of the Chichester Local Plan and Tangmere Neighbourhood Plan, and more recently, the TSDL, specifically in relation to the preparation of the Masterplan for the site. Engagement for the Local Plan was conducted between 2010 and 2015, whilst the TSDL engagement took place throughout 2019. A summary of both sets of engagement is provided below.

<sup>&</sup>lt;sup>5</sup> Legislation UK (1990) Town and Country Planning Act 1990

<sup>&</sup>lt;sup>6</sup> Chichester District Council (2015) 'Chichester Local Plan: Key Policies 2014-2029'. Available at: <a href="https://www.chichester.gov.uk/CHttpHandler.ashx?id=24759&p=0">https://www.chichester.gov.uk/CHttpHandler.ashx?id=24759&p=0</a>

#### 2.4.1 Previous wider Local Plan engagement

Stakeholder engagement took place in line with the planning regulations throughout the preparation of the wider Chichester Local Plan, and the Tangmere Neighbourhood Plan.

The process of allocating the TSDL within the adopted Chichester Local Plan required engagement throughout various stages including consultation on the Preferred Approach plan, Pre-submission consultation, and at Submission stage. During these consultation stages, the Council invited residents, businesses and organisations, including statutory consultees, to make representations on the draft proposed policies, sent out press releases, statutory public notices in newspapers and placed notices in parish magazines. All consultees were notified on their consultation database via email or printed letter, where relevant. Drop-in sessions were also held at locations across Chichester.

Stakeholders from Tangmere were also previously engaged using e-mails as part of the wider consultation process on the Publication version of the Tangmere Neighbourhood Plan between 30 April 2015 and 11 June 2015. Land ownership, communications and the timely inclusion of stakeholder views in the Tangmere Neighbourhood Plan came across as the main issues. Several businesses also highlighted that the masterplan would need to consider a range of opportunities and constraints to the laying out of the infrastructure, services, facilities and housing. An issue was also raised that given that the Neighbourhood Plan for Tangmere included the proposed allocation of small-scale housing and commercial development, it should have noted in advance that this would be subject to the resolution of highway safety and accessibility issues at the planning stage, or as part of the consultation on Community Right to Build Order.

#### 2.4.2 TSDL 2019 engagement

Key events that took place as part of the 2019 TSDL engagement are as follows:

- October 2018 First introductory meeting with ward member, chair of parish council and chair of parish council environment committee
- April 2019 Meeting with ward member and chair of parish council regarding engagement strategy and programme
- April 2019 Engagement website launched providing details on Countryside's proposed programme of local engagement (<u>www.countryside-tangmere.co.uk</u>). The website includes a 'Latest News' page where regular updates are posted, as well as advertising upcoming engagement events.
- April 2019 Introductory article published in the bi-monthly village newsletter 'Tangmere News'.
- May 2019 The first of a series of three masterplanning workshops was held with representatives of Tangmere Parish Council. The workshop focussed on site opportunities and constraints, and Tangmere's morphology and character, particularly any positive and negative aspects that should be considered as part of the village's future growth.
- June 2019 The second masterplanning workshop was held with representatives of Tangmere Parish Council. The workshop began by considering what makes a 'good place' and the implications of the 'One Village' vision within the Neighbourhood Plan. The workshop also looked at village-wide design objectives and principles that should inform the new development and how these would relate to the overarching vision for Tangmere
- June 2019 Community drop-in events were held over the course of two days in Tangmere Village Centre where members of the project team discussed the evolution of the TSDL Masterplan with the community. There were total of 66 attendees at the three community

drop-in sessions. Landowners were informed of the drop-in events in advance via email, with the event advertised in the village via leaflet drop and consultation website.

- June 2019 The third masterplanning workshop was held with representatives of Tangmere Parish Council. The structuring principles of the neighbourhood were considered, mapping the movement network, green infrastructure, drainage, key community facilities and centres, and residential neighbourhoods.
- August 2019 Update article published in Tangmere News.
- August 2019 Countryside wrote to residents of Saxon Meadow to provide an update on the latest masterplanning proposals
- September 2019 Countryside hosted a stand at Tangmere Village Fair where Countryside
  Ltd and the project team spoke to members of the public about the emerging proposals, in
  advance of the public consultation the week.
- September 2019 A public consultation was held between 12 noon and 8pm in 'the Hub' at
  the Village Centre in Tangmere. The landowners were informed of the consultation in
  advance via email, and the event was advertised in the village via direct mail to
  householders, the consultation website and in the August 2019 edition of the Tangmere
  News.
- October 2019 article published in Tangmere News
- December 2019 Article published in Tangmere News. A public Parish Council meeting
  was held at Tangmere Village Centre where the submitted version of the masterplan was
  presented to the parish council and local residents, and questions were answered from those
  present.
- January 2020 Article published in Tangmere News.

As part of the 2019 TSDL engagement process summarised above, both landowners and local residents have had opportunities to engage as part of the consultation process – with further engagement with Parish Council and Chichester Cycle Forum, as well as various other statutory consultees.

#### 2.4.2.1 Key themes emerging during the 2019 engagement process

The residents of Tangmere and the TSDL landowners are largely in favour of the TSDL Masterplan. However, the landowners expressed the desire to be more involved in the decision-making processes around the design and development of the site. Landowners highlighted that it is vital that the Masterplan is market-tested to give confidence in terms of deliverability. Consequently, further engagement and consultation around the design of TSDL would be welcomed by landowners.

There is a high level of support for the new development and optimism that the TSDL will provide an opportunity to create a mixed, balanced village where young people would like to live and contribute to the community. The new development should provide homes of an appropriate type, size and tenures to address the identified needs, as well as the market demand. Conversely, some stakeholders expressed concerns that the percentage of affordable houses is too high at 30%, but there was no opposition to providing specialised (e.g. accessible or adaptable) housing where it is deemed to be appropriate. Landowners have also suggested that the development should strive to facilitate the delivery of 1,500 dwellings, as opposed to 1,300 currently planned.

A petition opposing new homes behind existing housing on Cheshire Crescent was signed by 50 residents concerned that this could encourage Traveller access and lead to further development on the proposed open space. Stakeholders also raised the concern that

construction of new homes in this location could impact on the outlook of the church and amenity of residents in Cheshire Crescent.

Members of the public were supportive of the TSDL creating flexible open spaces that are inclusive for both new and existing residents, including play facilities that are suitable for children of all ages. There was a high level of support for the allotments, particularly in the proposed location, and it was suggested that the schools should have access to a garden area in order to promote outdoor learning. It was requested that consideration be given to providing open space and parks that are suitable for the older population in terms of design. There was also support amongst stakeholders for new gym facilities, as well as a new swimming pool.

Stakeholders suggested that the new school should be delivered as soon as possible to minimise the pressure on the existing school, along with better parking provisions, to prevent the impact on the wider village at drop off and pick up times.

There is also public support for the creation of small workshop spaces alongside retail units, in order to provide a variety of employment opportunities for new and existing residents.

Regarding existing services in Tangmere, such as the GP surgery and pumping station, stakeholders raised concerns that these would not have adequate capacity to cope with additional residents.

Residents supported the creation of new pedestrian and cycle ways, with respondents requesting improved sustainable links into and from the TSDL, along with improved access to surrounding villages and towns. The need for more affordable public transport to and from Tangmere was emphasised.

There is support to keep traffic movements along Malcolm Road to a minimum, in order to maintain the character of the new local centre and ensure the safety of children at the new primary school. Local residents felt that a no-through road would avoid congestion along Malcolm Road and improve road safety for families and children. Concerns around the potential increase in traffic levels and speeds (specifically coming from the A27) and its effect on pedestrian safety, were also raised. Emphasis was placed on children frequently crossing Meadow Way to get to the primary school. As such, it was requested that a new speed limit of 20mph be introduced both in the TSDL and in the existing village.

Concerns for the air quality and noise increase impacts in Tangmere, resultant from the proximity to the A27, and whether this would become worse with more development and vehicles were identified.

#### 2.5 Previous Equalities work

Prior to this EqIA, the Council carried out other forms of equalities analysis. In 2013, the 'Chichester Local Plan EqIA Phase 1', 'Chichester Local Plan EqIA Phase 1 Addendum' and 'Chichester Local Plan EqIA Phase 2' were produced with a focus on the potential equalities impacts of the wider Chichester Local Plan. In addition to the 2013 iterations, the Local Plan Review Preferred Approach EqIA was undertaken in 2018. An overview of these documents is provided below.

#### 2.5.1 Local Plan Phase 1 EqIA (2013)

Phase 1 of the Local Plan EqIA was produced alongside the Local Plan as a tool to assess the implications of planning policies upon the whole community. The first submission of the Phase 1 EqIA was in January 2013, while the second submission was an Addendum in July 2013. The update to the January 2013 EqIA was necessary because the consultation on the Local Plan

Preferred Approach from March to May 2013 resulted in some major amendments to the Local Plan policies. The reports informed public consultation and assessed a list of policies within the Local Plan to prevent discrimination against protected characteristic groups. Both EqIAs concluded that there were no negative impacts of the Local Plan policies on protected characteristic groups. The Local Plan was therefore considered to be inclusive to all people and groups and as such no mitigation measures were necessary.

#### **2.5.2** Local Plan Phase 2 EqIA (2013)

The Phase 2 assessment was submitted alongside the Local Plan. The changes from the Local Plan were not significant in terms of the Protected Characteristics, as the aims of the policies were similar to those in the Preferred Approach. The Phase 2 EqIA also identified that no negative impacts on protected characteristic groups would arise as a result of any of the Local Plan policies. The Local Plan was again considered to be inclusive to all people and groups and therefore no additional mitigation measures were necessary.

#### 2.5.3 Local Plan Review Preferred Approach EqlA (2018)

The Council adopted the Chichester Local Plan: Key Policies (2014-2029)<sup>7</sup> in July 2015. However, the Local Plan examination concluded that the Plan did not meet the full housing needs for the area. The Council were therefore required to undertake a Local Plan Review within five years to ensure that the plan area's housing needs were fully met. The Preferred Approach version of the Local Plan set out to achieve this by as identifying strategic locations suitable for development and proposed policies to meet the development needs of the Plan area.

The EqIA published in December 2018 considered the impact of the vision, objectives and policies contained in the Local Plan Preferred Approach. The EqIA indicated that there were no negative impacts on protected characteristic groups as a result of the Preferred Approach. The Local Plan was again considered to be inclusive to all people and protected characteristic groups, with no additional mitigation measures necessary.

<sup>&</sup>lt;sup>7</sup> Chichester District Council (2015) 'Chichester Local Plan: Key Policies 2014-2029'

# 3 Area profile

#### 3.1 Overview

The demographic profile of the area in which the scheme is located is outlined below. This shows the proportion of people with different protected characteristics living in Tangmere (where this data is available) and provides Chichester district, the South East region and England as comparators. Maps of the site based on nationally available data are included in Appendix B.

#### 3.2 Overview

#### 3.2.1 Age

The table below shows the population by age group including children, young people, the working age population and older people. Please note the groups below are not mutually exclusive and the columns are not intended to sum to 100%.

Table 3.1: Population by age group

Age	Tangmere	Chichester	South East	England
Children (aged 0- 15)	23%	16%	19%	19%
Young people (aged 16-24)	9%	9%	10%	11%
Working age population (aged 16-64)	63%	57%	61%	63%
Older people (aged 65 and over)	14%	27%	19%	18%

Source: Office for National Statistics (2018) Mid-Year Population Estimates

The table above shows:

- Tangmere has a significantly higher proportion of children aged 0-15 than Chichester (23% compared to 16%), and a slightly proportion than both the South East and England (23% compared to 19%).
- The proportion of young people in Tangmere (aged 16-24) is the same as Chichester (9%), and largely in line with both the South East (10%) and England (11%) averages.
- The working age population (aged 16-64) in Tangmere (63%) is in line with the South East (61%) and England (63%) averages, but is considerably higher than Chichester (57%).
- Older people make up 14% of the Tangmere population. This is lower than both the South East and England averages (19% and 18%, respectively) and significantly lower than Chichester average (27%).

#### 3.2.2 Disability

The table below shows the proportion of the population with a disability that limits their day-to-day activities.

Table 3.2: Population by disability

Disability	Tangmere	Chichester	South East	England
Day-to-Day Activities Limited (either a little or a lot)	14%	17%	16%	18%

Source: Census (2011)

The table above shows that the proportion of the Tangmere population whose day-to-day activities are limited either a little or a lot (14%) is slightly lower than the Chichester (17%), South East (16%) and England (18%) averages.

#### 3.2.3 Gender reassignment

There is no robust data for gender variant people in the study area or the UK more widely. The Government Equalities Office, though, has estimated that the size of the Trans community in the UK could range 200,000 to 500,000.8

#### 3.2.4 Marriage and civil partnership

No relevant impacts are anticipated with regard to marriage and civil partnership, therefore, demographic data for this groups have not been included in the area profile.

#### 3.2.5 Pregnancy and maternity

The table below shows the number of live births and the Total Fertility Rate (TFR) for Chichester, South East and England. No data is available for Tangmere.

Table 3.3: Population by birth and fertility rates

Live births	991	96,748	625,651
TFR	1.71	1.74	1.7

**South East** 

**England** 

Source: Office for National Statistics (2018) Live births in England and Wales (data not available at ward level).

The table above shows that the live births and TFR in Chichester are in line with both the South East and England.

#### 3.2.6 Race and ethnicity

Births and fertility rate

The below table provides a breakdown of the population of Tangmere, Chichester, South East and England by ethnicity.

<sup>8</sup> Government Equalities Office (2018): 'Trans People in the UK'. Available at: https://assets.publishing.service.gov.uk/government/uploads/system/uploads/attachment\_data/file/721642/GEO-LGBT-factsheet.pdf

Table 3.4: Population by race and ethnicity

Race and ethnicity	у	Tangmere	Chichester	South East	England
	White British	91.9%	93%	85.2%	79.8%
	White Irish	0.8%	0.7%	0.9%	1%
White	White Gypsy or Irish Traveller	1%	0.2%	0.2%	0.1%
	Other White	3.4%	3.1%	4.4%	4.6%
	White and Black Caribbean	0.2%	0.2%	0.5%	0.8%
Mixed/multiple ethnic groups	White and Black African	0.3%	0.1%	0.3%	0.3%
	White and Asian	0.2%	0.3%	0.7%	0.6%
	Other Mixed	0.2%	0.3%	0.5%	0.5%
	Indian	0.3%	0.4%	1.8%	2.6%
	Pakistani	0%	0%	1.1%	2.1%
Asian/Asian British	Bangladeshi	0%	0.1%	0.3%	0.8%
	Chinese	0.6%	0.3%	0.6%	0.7%
	Other Asian	0.5%	0.6%	1.4%	1.5%
Black/African/	Black African	0.4%	0.3%	1%	1.8%
Caribbean/Black British	Black Caribbean	0%	0.1%	0.4%	1.1%
	Other Black	0%	0.1%	0.2%	0.5%
Other atheris	Arab	0%	0.1%	0.2%	0.4%
Other ethnic group	Any other ethnic group	0.1%	0.1%	0.4%	0.6%

Source: Census (2011)

#### The above table shows:

- The ethnic composition of Tangmere is largely in line with the Chichester, South East and England averages.
- The White British population in Tangmere (91.9%) is in line with Chichester (93%), but higher than both the South East (85.2%) and England (79.8%) averages.
- White Gypsy or Irish Traveller proportion of the population in Tangmere (1%) is considerably higher than the Chichester (0.2%), South East (0.2%) and England (0.1%) averages.
- The proportion of Asian/Asian British and Black African, Black Caribbean and Black British population is in line with the Chichester average, but noticeably lower than South East and England averages: Indian (0.3% compared to 1.8% and 2.6%, respectively), Pakistani (0% compared to 1.1% and 2.1%, respectively), Other Asian (0.5% compared to 1.4% and 1.5%, respectively), Black African (0.4% compared to 1%, and 1.8%, respectively), Black Caribbean (0% compared to 0.4% and 1.1%, respectively).

#### 3.2.7 Religion and belief

The table below provides a religious profile of Tangmere, compared with Chichester, South East and England.

Table 3.5: Population by religion and belief

Disability	Tangmere	Chichester	South East	England
Christian	66%	66.1%	59.8%	59.4%
Buddhist	0.4%	0.4%	0.5%	0.5%
Hindu	0.3%	0.2%	1.1%	1.5%
Jewish	0%	0.1%	0.2%	0.5%
Muslim	0%	0.4%	2.3%	5%
Sikh	0%	0%	0.6%	0.8%
Other Religion	0.7%	0.5%	0.5%	0.4%
No Religion	32.6%	24.6%	27.7%	24.7%
Religion Not Stated	5.9%	7.6%	7.4%	7.2%

Source: Census (2011)

The table above shows:

- The religious makeup of Tangmere population is largely in line with the Chichester average.
- However, the Christian population in Tangmere (66%) is higher than both the South East (59.8%%) and England (59.4%) averages.
- The Hindu population living in Tangmere is a fifth of the size of the England average (0.3% compared to 1.5%).
- There is no Muslim population living in Tangmere.
- The proportion of the population in Tangmere that has no religion is considerably higher than the Chichester, South East and England averages (32.6% compared to 24.6%, 27.7% and 24.7%, respectively).

#### 3.2.8 Sex

The table below shows the proportion of the population who are male and female in Tangmere compared to Chichester, South East and England.

Table 3.6: Population by sex

Births and fertility rate	Tangmere	Chichester	South East	England
Male	48%	48%	49%	49%
Female	52%	52%	51%	51%

Source: Office for National Statistics (2018) Mid-Year population estimates

The proportion of men and women in Tangmere is in line with Chichester, South East and national averages.

#### 3.2.9 Sexual orientation

There is no data available on this protected characteristic for the study area. However, emerging experimental statistics relating to sexual identity are available nationally and at a regional level.

In 2016, estimates from the Annual Population Survey (APS)<sup>9</sup> showed that 93% of the UK population identified as heterosexual or straight and 2% of the population identified themselves as lesbian, gay or bisexual (LGB). This comprised of:

- 1.2% identifying as gay or lesbian
- 0.8% identifying as bisexual
- A further 0.5% of the population identified themselves as "Other", which means that they did
  not consider themselves to fit into the heterosexual or straight, bisexual, gay or lesbian
  categories.
- A further 4.1% refused or did not know how to identify themselves.

#### 3.2.10 Socio-economic data

#### Table 3.7: Employment rate of population

The table below shows the proportion of the populations of Chichester, the South East and England who are employed and unemployed.

Employment status	Chichester	South East	England
% Employment rate (% 16-64 year olds)	82.1%	78%	75.4%
% Unemployment rate (% 16-64 year olds)	3.8%	3.5%	4.2%

Source: Office for National Statistics (2018) Annual Population Survey

The table above shows that the employment rate in Chichester (82.1%) is slightly higher than both the South East (78%) and England (75.4%) averages. The unemployment rate in Chichester is in line with both the region and national averages.

#### 3.3 Summary

Table 3.8 below demonstrates where demographic groups in Tangmere are under or overrepresented when compared to the regional and national averages, where this data is available.

Table 3.8: Summary of demographic groups

Protected characteristic group Regional average **National average** Children Age Above average Above average Younger people In line In line Working age In line In line Older people Below average **Below average Day-to-Day Activities Limited** Disability **Below average Below average** (either a little or a lot)

<sup>&</sup>lt;sup>9</sup> Source: Office for National Statistics (2017): Available at: <a href="https://www.ons.gov.uk/peoplepopulationandcommunity/culturalidentity/sexuality/bulletins/sexualidentityuk/2016">https://www.ons.gov.uk/peoplepopulationandcommunity/culturalidentity/sexuality/bulletins/sexualidentityuk/2016</a>

Protected characteris	tic group	Regional average	National average
Gender reassignment		No data available	No data available
Marriage and civil partne	ership	n/a	n/a
Pregnancy and maternity	Live births	No data available	No data available
	TFR	No data available	No data available
Race and ethnicity	White	Above average	Above average
	White Gypsy or Irish Traveller	Above average	Above average
	Mixed/multiple ethnic groups	Below average	Below average
	Asian/Asian British	Below average	Below average
	Black/African/Caribbean/Black British	Below average	Below average
	Other ethnic group	Below average	Below average
Religion and belief	Christian	Above average	Above average
	Minority religions	Below average	Below average
	No religion/not stated	Above average	Above average
Sex	Female	In line	In line
	Male	In line	In line
Sexual orientation		No data available	No data available

Source: Mott MacDonald, 2020

## 4 Impact assessment

#### 4.1 Overview

This section of the report presents the impacts that have been identified in relation to protected characteristic groups. Wherever possible, findings from the wider literature have been included to provide supporting evidence. Impacts that have been identified for the TSDL include those in relation to the construction phase, new housing development, the creation of new community facilities, an improved public realm and loss of income.

Where impacts have not been stated, this is because it is felt that no impact would disproportionately or differentially impact the protected characteristic group.

Table 4.1: Impact assessment

Impacts arising due to CPO			
Impact	Protected characteristic groups affected	Supporting evidence	
Potential loss of income due to loss of land used for agricultural purposes, including the growing of crops.	Older people	Older people tend to have less financial flexibility than the general population and may be disproportionately affected by the financial implications of the CPO due to loss of agricultural land. Research suggests that those who are older when they are made redundant experience additional barriers in returning to employment and achieving financial stability again. 10  As the proposed scheme will lead to a loss of agricultural land, adverse impacts on financial security of older people might arise should they be landowners.	
Impact of redundancy on health and wellbeing due to loss of agricultural land potentially used for business purposes.	Older people	Evidence suggests that the health and wellbeing of older people are particularly vulnerable to impacts associated with involuntary unemployment. This group can be disproportionately negatively impacted by a lower likelihood or re-employment, loss of income and social severance of work-based interactions. <sup>11</sup>	
		Should the redevelopment result in loss of employment currently provided on agricultural land, this may negatively impact older people.	
Impact of increased noise exposure associated with the construction phase of the development.  Children Older people Disabled people Religious groups	Increased noise exposure has been linked to several negative health outcomes for <b>children</b> , <b>older people</b> and <b>disabled people</b> as they are more vulnerable to the negative healthcare outcomes which occur as a result.		
	· ·	Noise levels due to increased construction traffic in proximity to schools, or community facilities frequently used by <b>children</b> can negatively impact their concentration and long-term cognitive development. <sup>12</sup> A children's nursery and a primary school are in	

Leeds University Business School (2004): 'The Economic and Social Impact of Redundancies from Corus and Allied Steel and Wire in Wales'

<sup>11</sup> Gallo, W. T., Bradley, E. H., Falba, T. A., Dubin, J. A., Cramer, L. D., Bogardus Jr, S. T., & Kasl, S. V. (2004). Involuntary job loss as a risk factor for subsequent myocardial infarction and stroke: findings from the Health and Retirement Survey'. American journal of industrial medicine, 45(5), 408-416

<sup>12</sup> World Health Organisation (2011): 'Burden of disease from environmental noise Quantification of healthy life years lost in Europe'. Available at http://www.euro.who.int/\_\_data/assets/pdf\_file/0008/136466/e94888.pdf

proximity of TSDL and are likely to be impacted by increased noise exposure, and a new school could be created at the early stages of the development.

Health impacts of increased noise exposure on older people include cardiovascular disease, sleep deprivation, stress and anxiety. <sup>13</sup>

Changes to noise levels can impact those with learning disabilities by creating challenging behaviours. Also, noise can discourage disabled people from participating in activities outside the home, leading to social isolation.<sup>14</sup>

There is a church located next to the boundary of the TSDL site. An increase in noise throughout construction has the potential to impact religious ceremonies, should these take place when constructions works are taking place. Religious groups may therefore be impacted from an increased exposure to construction noise.

Should construction of the TSDL lead to a significant increase in noise levels, these groups may be differentially impacted.

Impact of reduced air quality associated with the construction phase of the development.

- Children
- Older people Pregnant women
- Disabled people

**Children** can be negatively affected by reduced air quality, as they have faster breathing rates, their lungs are still developing (and thus are more susceptible to changes in air quality) and they are more likely to spend time outdoors<sup>15</sup>, where changes in air quality tend to be greatest.

Older people are more likely to have respiratory or cardiovascular illness when compared to most other age groups, making them more susceptible to the effects of reduced air quality. Those with COPD (Chronic Obstructive Pulmonary Disorder) are particularly at risk. <sup>16</sup> COPD occurs most often in older adults and can also affect people in their middle ages. <sup>17</sup>

Pregnant women living in areas with poor air quality are at risk of giving birth to a baby with a low birthweight, which can lead to an increased risk of the child developing a chronic disease in later life. Research conducted by the Royal College of Physicians indicates that air pollution may negatively impact upon the growth, intelligence and weight of babies in the womb.<sup>18</sup>

Disabled people with heart or lung conditions are particularly vulnerable to serious negative health outcomes linked to reduced air quality.<sup>19</sup>

Should construction of the TSDL lead to a significant increase in air pollution in the local area, these groups may be differentially impacted.

Potential increase in

Children

Construction of the proposed scheme is likely to increase vehicle

<sup>13</sup> World Health Organisation (2011): 'Burden of disease from environmental noise Quantification of healthy life years lost in Europe'.

<sup>&</sup>lt;sup>14</sup> Scope (undated) 'Challenging behaviour', Available at <a href="https://www.scope.org.uk/support/parents/challenging-behaviour/reasons">https://www.scope.org.uk/support/parents/challenging-behaviour/reasons</a>

<sup>&</sup>lt;sup>15</sup> Asthma UK, Pollution, available at: https://www.asthma.org.uk/advice/triggers/pollution/

<sup>16</sup> British Heart Foundation (no date): 'Air pollution and cardiovascular disease'. Available at: <a href="https://www.bhf.org.uk/about-us/our-pollicies/preventing-heart-disease/air-pollution">https://www.bhf.org.uk/about-us/our-pollicies/preventing-heart-disease/air-pollution</a>

<sup>17</sup> https://www.healthline.com/health/copd/age-of-onset

<sup>18</sup> Royal College of Physicans (2016): 'Every breath we take: the lifelong impact of air pollution', available at:

<sup>&</sup>lt;sup>19</sup> Department for Environmental Food and Rural Affairs (2013): 'Guide to UK Air Pollution Information Resources'.

traffic flow during the construction phase and barriers to accessing the community resources.

Older people Disabled

people

movements and congestion around Tangmere and the surrounding area. There is a potential negative impact of increased traffic on **children**, **older people** and **disabled people**. These protected characteristic groups are likely to be regular users of at least one of the community facilities identified to be of close proximity to the TSDL site (please see figure 2.2).

Increased traffic in proximity to schools, or community facilities that are frequently used by **children** can also negatively impact their concentration and long term cognitive development.<sup>20</sup> Stakeholders also expressed their concerns over traffic speeds and the severance impacts affecting the pedestrian safety of children crossing the Meadow Way to get to the primary school.

Research evidence also shows that the presence of vehicular traffic can present a barrier to ability of disabled people<sup>21</sup> and older people<sup>22</sup> in accessing community resources.

Access to employment opportunities

- Younger people
- BAME groups

Research shows that youth unemployment has consistently been an issue in the UK for around a decade. The unemployment rate for young people aged 16-24 is proportionally higher when compared to other age groups.<sup>23</sup>

Research has found that BAME (Black, Asian and Minority Ethnic) groups are at a disadvantage compared to the White British population, with such inequalities persisting over time. Unemployment rates are particularly high among the African, White Gypsy/Irish Traveller, Pakistani and Bangladeshi ethnic groups.<sup>24</sup>

Temporary employment generated through the need to provide construction and non-construction support throughout the construction period would benefit young people and BAME groups.

#### Impacts arising due to development of the Tangmere Strategic Development Location

Impact	Protected characteristic groups affected	Supporting evidence
Delivery of 1,300 homes, 30% of which will be affordable	<ul><li>Young people</li><li>BAME groups</li></ul>	A study published by Joseph Rowntree Foundation states that in 2020 competition for the limited supply of social housing will increase. It is predicted that more young people will stay at home for longer, while others will be forced to live in lower-end accommodation as a result of low incomes. Therefore, low-income and vulnerable young people should have improved access to social rented

<sup>20</sup> World Health Organisation (2011): 'Burden of disease from environmental noise Quantification of healthy life years lost in Europe'. Available at http://www.euro.who.int/\_data/assets/pdf\_file/0008/136466/e94888.pdf

<sup>21</sup> House of Commons Women and Equalities Committee (2017): 'Building for Equality: Disability and the Built Environment'. Available at: https://publications.parliament.uk/pa/cm201617/cmselect/cmwomeq/631/631.pdf

<sup>&</sup>lt;sup>22</sup> Graham, H et al (2018): 'The experiences of everyday travel for older people in rural areas: A systematic review of UK qualitative studies'. Available at: <a href="https://www.sciencedirect.com/science/article/pii/S2214140518303827">https://www.sciencedirect.com/science/article/pii/S2214140518303827</a>

<sup>23</sup> EY Foundation (2016): 'The employment landscape for young people in the UK'. Available at: https://www.ey.com/Publication/vwLUAssets/Employment landscape for young people in the UK/\$FILE/Employment%20landscape%20for%20young%20people%20in%20the%20UK%20-%20final%20report.pdf

<sup>&</sup>lt;sup>24</sup> Joseph Rowntree Foundation (2015): 'Ethnic Minority Disadvantage in The Labour Market'.

housing.25

BAME households may also be impacted by the availability of affordable housing. In 2017, it was reported that rents were less affordable for most BAME groups when compared to White British households. Two-fifths of people from a BAME background lived in low-income households, and 52% of Black African, Black Caribbean, and Black British households lived in Council accommodation compared to 24 per cent of White British.<sup>26</sup>

The above groups are therefore likely to benefit from new, affordable housing as a result of the TSDL. However, in the stakeholder engagement process, there were concerns around the proportion affordable housing proposed (30%) being too high.

Delivery of 1,300 homes which will utilise sustainable design and construction techniques and be more energy efficient.

- Children
- Older people
- BAME groups
- Disabled people

Research shows that well insulated homes are important to children as cold housing can be detrimental to their physical and mental health.<sup>27</sup>

Older people are particularly vulnerable to the effects of cold housing as they spend 80% of their time in their home, <sup>28</sup> considerably more when compared to the general population. Conditions such as arthritis and rheumatism disproportionately effect older people and are also exacerbated by cold living conditions. <sup>29</sup> Research shows that damp, cold and unfit housing can lead to a range of health problems for older people including respiratory conditions, arthritis, heart disease and stroke. Poor housing can also lead to mental health problems caused by stress and anxiety, often exacerbated by worries about high energy bills and fuel poverty. <sup>30</sup>

In 2016, 17% of BAME households in England were living in fuel poverty compared to 10% of White households (including White ethnic minorities).<sup>31</sup>

Research has highlighted that over a third of **disabled people** think that their impairment or condition has an impact on the amount of energy that they consume and pay for. For example, those with reduced mobility may be required to use the heating more to stay warm.<sup>32</sup> Therefore, a more energy efficient house may help to ensure that disabled people have less expensive energy bills. The above groups are therefore likely to benefit from new homes built with sustainable construction techniques and enhanced energy efficiency.

<sup>25</sup> Joseph Rowntree Foundation, 'Housing options and solutions for young people in 2020" (2012) Available at: https://www.irf.org.uk/report/housing-options-and-solutions-young-people-2020

<sup>&</sup>lt;sup>26</sup> The Poverty Site (2017). See: http://www.poverty.org.uk/06/index.html

<sup>27</sup> Marmot Review Team (2011) 'The Health Impacts of Cold Homes and Fuel Poverty'. London: Department of Epidemiology and Public Health, University College London.

<sup>&</sup>lt;sup>28</sup> The Housing and Ageing Alliance. (2013). 'Policy Paper: Health, Housing and Ageing'

<sup>&</sup>lt;sup>29</sup> The Housing and Ageing Alliance. (2013). 'Policy Paper: Health, Housing and Ageing'

<sup>30</sup> Matt Barnes, Carl Cullinane, Sara Scott and Hannah Silvester, People living in bad housing – numbers and health impacts (2013) https://england.shelter.org.uk/\_data/assets/pdf\_file/0010/726166/People\_living\_in\_bad\_housing.pdf

<sup>&</sup>lt;sup>31</sup> Department for Business, Energy and Industrial Strategy (2018): 'Fuel Poverty'.

<sup>32</sup> Scope (2018): 'Out in the cold'. Available at: <a href="https://www.barrowcadbury.org.uk/wp-content/uploads/2018/03/Out-in-the-cold-Scope-report.pdf">https://www.barrowcadbury.org.uk/wp-content/uploads/2018/03/Out-in-the-cold-Scope-report.pdf</a>

Delivery of 1,300 mixed tenure homes of varied size and type.

ChildrenBAME

groups

A 2016 report highlighted that 3.6 million **children** in England are thought to be affected by poor housing, and a higher proportion of children live in overcrowded conditions than any other age group. Overall, overcrowded conditions present a potential source of stress and can negatively impact a child's emotional and physical health in the long term.<sup>33</sup>

Research by the Runnymede Trust highlighted that people from all BAME groups are more likely to live in overcrowded housing when compared to the White British population. Around 40% of Black African and 36% of Bangladeshi people in the UK live in overcrowded housing.<sup>34</sup>

The above groups may therefore benefit should the TSDL ensure houses of varied size are built and appropriately allocated upon completion.

Delivery of a two-form entry primary school including early years provision. Children

Education is fundamental to improving health and plays a vital role in social, human and economic development. Education is seen as critical for breaking the poverty cycle, with schools acting as the central focus of many communities.<sup>35</sup> The delivery of a two-form entry primary school will therefore benefit children (aged 5-11 years).

Children (aged 3-5 years), particularly those from disadvantaged backgrounds, will also benefit from high quality early years provision at the school. It is the social skills and improved motivation that are gained in this setting that can lead to lower levels of special education and school failure and higher educational achievement in the future.<sup>36</sup>

Children, particularly those from disadvantaged backgrounds, are therefore likely to benefit from the new two-form entry primary school, which includes early years provision.

Delivery of public open space including 2.1ha of allotments and 0.8ha for a community orchard.

- Disabled people Pregnant women
- Older people

Research into the health benefits of green space has found that it can positively impact both physical and mental health, highlighting the potential impact of increased green space for those who are disabled. Access to safe green and open space can benefit people with mental health illnesses as evidence suggests that this can significantly improve people's mental health and wellbeing. Spending

National Children's Bureau (2016): 'Housing and the health of young children: Policy and evidence briefing for the VCSE sector'. Available at: https://www.ncb.org.uk/sites/default/files/field/attachment/Housing%20and%20the%20Health%20of%20Young%20Children.pdf

<sup>34</sup> Runnymede Trust (2016) 'Ethnic Inequalities in London: Capital For All'. Available at: https://www.runnymedetrust.org/uploads/images/London%20Inequality%20report%20v3.pdf

<sup>35</sup> Global Partnership for Education (no date): 'Benefits of Education'. Available at: <a href="https://www.globalpartnership.org/benefits-of-education">https://www.globalpartnership.org/benefits-of-education</a>

<sup>36</sup> Edward C. Melhuish, Institute for the Study of Children, Families & Social Issues, Birkbeck, University of London, 'A literature review of the impact of early years provision on young children, with emphasis given to children from disadvantaged backgrounds'

time in green and open space can reduce stress, restore thoughts and attention, initiate reflection, reduce mental fatigue and improve cognition.<sup>37</sup>

Evidence suggests that **pregnant women**'s exposure to green space can improve children's development in the womb.<sup>38</sup> Access to safe green and open space can also benefit pregnant women by reducing blood pressure and depression.<sup>39</sup>

Research shows that gardening can have a positive impact on older people, suggesting that an allotment would be beneficial to this group. According to research, gardening can be beneficial to an older person's mental health, sense of responsibility, connection to others and continuation of learning. Gardening, especially in a community environment, can also alleviate feelings of loneliness in this group. 40 Stakeholders have identified the need for accessible open spaces and parks designed for older people.

The above groups are therefore likely to benefit from the public open space, including the 2.1ha allotments and 0.8ha of community orchard.

Delivery of 1.9ha formal sports provision (sport pitches, sports pavilion, children's play area)

- Children
- Younger people
- Older people
- BAME groups
- Disabled people

**Children** are particularly likely to benefit from increased formal sports provision, including a designated children's play area. Research suggests that, in early childhood, children gain vital social, conceptual and creative skills through outdoor free play.<sup>41</sup>

Increased recreational space, including access to formal sport provisions, can provide numerous health benefits for younger people. Such benefits include reduced body fat and the promotion of healthy weight, enhanced bone and cardio-metabolic health and enhanced psychological wellbeing. <sup>42</sup> The need for new gym facilities was also emphasised throughout the engagement process, where stakeholders additionally requested a swimming pool to be included as part of the planning proposals in Tangmere.

<sup>&</sup>lt;sup>37</sup> Hartig, T. Mang, M. Evans, G.W (1991) Restorative effects of natural environment experiences; Hartig, T. Mitchell, R. DE VRIES, S. and Frumkin, H. (2014) Nature and health; Herzog, T. Black, A.M. Fountaine, K.A. Knotts, D.J (1997) Reflective and attentional recovery as distinctive benefits of restorative environments; Kaplan, R and Kaplan, S (1989) The experience of nature: A psychological perspective; Ulrich, R.S, Simmons R.F, Losito B.D, Fiority, E, Miles, M.A and Zeison, M. (1991) Stress recovery during exposure to natural and urban environments.

<sup>38</sup> Dadvand, P. Wright, J. Martinez, D. Basagana, X. McEachan, R.R.C. Cirach, M. Gidlow, C.J. De Hoogh, K. Grazuleviciene, R. and Nieuwenhuijsen, M.J. (2014) Inequality, green spaces, and pregnant women: roles of ethnicity and individual and neighbourhood socioeconomic status.

<sup>&</sup>lt;sup>39</sup> Grazuleviciene, R. Dedele, A. Danileviciute, A. Venclovine, J. Grazulevicius, T. Andrusaityte, S. Uzdanaviticute, I and Nieuwenhuijsen, M.J. (2014) The Influence of Proximity to City Parks on Blood Pressure in Early Pregnancy; McEachan, R.R. Prady, S.L. Smith, G. Fairley, L. Cabieses, B. Gidlow, C. Wright, J Dadvand, P. Van Gent, D and Nieuwenhuijsen, M.J. (2016) The association between green space and depressive symptoms in pregnant women: moderating roles of socioeconomic status and physical activity.

<sup>&</sup>lt;sup>40</sup> The King's Fund (2016): 'Gardens and health: Implications for policy and practice'. Available at: https://www.kingsfund.org.uk/sites/default/files/field/field\_publication\_file/Gardens\_and\_health.pd

<sup>&</sup>lt;sup>41</sup> Nation Children's Bureau (2007): 'Free Play in Early Childhood'

<sup>&</sup>lt;sup>42</sup> Nina Morris, 'OPENspace: the research centre for inclusive access to outdoor environments', 2003 Available at: <a href="http://www.openspace.eca.ed.ac.uk/wp-content/uploads/2015/10/Health-Well-being-and-Open-Space-literature-review.pdf">https://www.openspace.eca.ed.ac.uk/wp-content/uploads/2015/10/Health-Well-being-and-Open-Space-literature-review.pdf</a> and 'Access to green and open spaces and the role of leisure services' <a href="https://www.kingsfund.org.uk/projects/improving-publics-health/access-green-and-open-spaces-and-role-leisure-services">https://www.kingsfund.org.uk/projects/improving-publics-health/access-green-and-open-spaces-and-role-leisure-services</a>

With regards to an active environment, physical activity is proven to be beneficial to the health of **older people**. People over the age of 65 who spend an average of 10 hours or more a day sedentary have higher rates of falls, obesity, heart disease and premature death compared to the general population.<sup>43</sup> Similarly, older people who are physically active have lower rates of all-cause mortality, type 2 diabetes, high blood pressure and stroke.<sup>44</sup> Evidence also suggests that the health of older people increases where there is more space for walking close to home, such as green spaces.<sup>45</sup>

Evidence shows that individuals from **BAME** backgrounds are twice as likely as White British people to use parks and green spaces to meet and socialise with friends and participate in sporting activity.<sup>46</sup>

Research by Public Health England suggests that disabled people are half as likely as non-disabled people to be physically active. For example, only one in four people with learning difficulties take part in physical activity each month compared to over half of those without a disability.<sup>47</sup>

The above groups are therefore likely to benefit from the 1.9ha of formal sports provision (sport pitches, sports pavilion, children's play area).

Creation of a network of pedestrian and cycle links

- Children Younger
- younger people
- Working age people
- Disabled people
- BAME groups

Children who cannot move about safely and independently on foot and bicycle often become more dependent on their parents for mobility needs, and less physically active themselves. This, in turn, reduces opportunities for children to develop certain cognitive, motor and physical skills – as well as contributing towards childhood obesity risks.<sup>48</sup>

Currently, 41% trips made to school by children between the ages of five and ten are made by car. If walking, cycling and scooting to school was promoted, this would have an impact on air pollution, especially around school gates when currently parents are dropping off / picking up children.<sup>49</sup>

Promotion of active travel over private car use would have a large impact on younger people and working age people due to the likelihood of the modal switch, especially on a commute to work. A study examining individual, employment and psychosocial factors

<sup>&</sup>lt;sup>43</sup> NHS (2018): 'Exercise as you get older'. Available at: https://www.nhs.uk/live-well/exercise/exercise-as-you-get-older/

<sup>44</sup> World Health Organization (no date): 'Physical activity in older adults'. Available at: http://www.who.int/dietphysicalactivity/factsheet\_olderadults/en/ http://www.who.int/dietphysicalactivity/factsheet\_olderadults/en/

<sup>&</sup>lt;sup>45</sup> Public Health England (2014): 'Everybody active, every day'. Available at: <a href="https://assets.publishing.service.gov.uk/government/uploads/system/uploads/attachment\_data/file/374914/Framework\_13.pdf">https://assets.publishing.service.gov.uk/government/uploads/system/uploads/attachment\_data/file/374914/Framework\_13.pdf</a>

<sup>46</sup> Fields in Trust. (2018); Revaluing Parks and Green Spaces: 'Measuring their economic and wellbeing value to individuals'

<sup>&</sup>lt;sup>47</sup> Public Health England (2016) Health matters: getting every adult active every day.

<sup>&</sup>lt;sup>48</sup> WHO, Health co-benefits of climate change mitigation -Transport sector, 2011

<sup>&</sup>lt;sup>49</sup> Health matters: air pollution <a href="https://www.gov.uk/government/publications/health-matters-air-pollution/health-matters-a

influencing walking to work found walkers were younger (and generally under 30), did not have a car or free car parking at work, were more confident about including walking in their commute, and had support from colleagues. <sup>50</sup> Also, adults who commute to work by active and public modes of transport have been shown to have significantly lower body mass index (BMI) and percentage body fat than their counterparts using private cars. <sup>51</sup>

Cycling infrastructure often does not cater for the needs of disabled people. This is largely due to cycling infrastructure not being inclusive or adopted to specific needs. It is therefore important that the needs of disabled cyclists are considered in infrastructure design.<sup>52</sup> Regular physical activity can also improve mental health amongst those with serious mental illness.<sup>53</sup>

According to a 2011 research report published by TfL, BAME groups are currently under-represented in cycling.<sup>54</sup> It is therefore important that this group are considered in the promotion of active travel.

The above groups are therefore likely to benefit from a network of pedestrian and cycle links.

Delivery of a 'Village Main Street' with units for retail and business use Young people BAME

groups

Research shows that youth unemployment has consistently been an issue in the UK for around a decade. The unemployment rate for young people aged 16-24 is proportionally higher when compared to other age groups.<sup>55</sup>

Research has found that BAME groups are at a disadvantage compared to the White British population, with such inequalities persisting over time. Unemployment rates are particularly high among the African, White Gypsy/Irish Traveller, Pakistani and Bangladeshi ethnic groups.<sup>56</sup>

An increase in employment opportunities as a result of new business and retail units located on the TSDL is therefore likely to positively impact younger people and BAME groups.

Delivery of a new community centre

Older people

Disabled people

A community centre provides a public location in which members of a specific community can come together as a group to enjoy group activities, social support and public information that can change in response to local community needs.<sup>57</sup> Community centres are likely to benefit groups that are more likely to experience loneliness, by

Verplanken B, Walker I, Davis A, Jurasek M. 'Context change and travel mode choice: combining the habit discontinuity and self-activation hypotheses.' (2008)

<sup>&</sup>lt;sup>51</sup> Flint E, Cummins S, Sacker A. 'Associations between active commuting, body fat, and body mass index: population based, cross sectional study in the United Kingdom.' Available at: <a href="https://www.bmj.com/content/349/bmj.g4887">https://www.bmj.com/content/349/bmj.g4887</a>

<sup>&</sup>lt;sup>52</sup> We are Cycling UK (2017): 'What is inclusive cycling?'. Available at: https://www.cyclinguk.org/blog/what-inclusive-cycling

<sup>53</sup> Richardson, C., Faulkner, G., McDevitt, J., Skrinar, G., Hutchinson, D., Piette, J. (2005) Integrating physical activity into mental health services for persons with serious mental illness.

<sup>&</sup>lt;sup>54</sup> Transport for London (2011): 'What are the barriers to cycling amongst ethnic minority groups and people from deprived backgrounds?'. Available at: http://content.tfl.gov.uk/barriers-to-cycling-for-ethnic-minorities-and-deprived-groups-summary.pd

<sup>55</sup> EY Foundation (2016): 'The employment landscape for young people in the UK'. Available at: https://www.ey.com/Publication/vwLUAssets/Employment landscape for young people in the UK/\$FILE/Employment%20landscape%20for%20young%20people%20in%20the%20UK%20-%20final%20report.pdf

<sup>56</sup> Joseph Rowntree Foundation (2015): 'Ethnic Minority Disadvantage in The Labour Market'.

<sup>57</sup> My Community (2017): 'Community hubs for local services'. Available at: <a href="https://mycommunity.org.uk/help-centre/resources/local-services/community-hubs/">https://mycommunity.org.uk/help-centre/resources/local-services/community-hubs/</a>

providing a means for social interaction and engagement.

According to Age UK, there are currently 1.4m lonely older people living in England. Loneliness occurs when people's ability to have meaningful conversations and interactions is inhibited. Community participation and involvement is one way of supporting those experiencing loneliness.<sup>58</sup>

A 2017 survey conducted by disability charity Scope found that 67% of disabled people felt lonely in the past year, and on a typical day one in eight disabled people had less than half an hour's interaction with someone else. Further research shows that those with physical and mental health conditions can be more likely to be isolated because of their condition, which can ultimately increase feelings of loneliness amongst this group. 60

The importance of community activities was also identified as part of the stakeholder engagement process, where stakeholders put an emphasis on increased retail activity, facilities and new village centre.

The creation of a new community centre may therefore benefit the above groups by providing a local space for social interaction and engagement.

<sup>58</sup> Age UK (2018): 'All the Lonely People'. Available at: <a href="https://www.ageuk.org.uk/globalassets/age-uk/documents/reports-and-publications/reports-and-briefings/loneliness/loneliness-report\_final\_2409.pdf">https://www.ageuk.org.uk/globalassets/age-uk/documents/reports-and-publications/reports-and-briefings/loneliness/loneliness-report\_final\_2409.pdf</a>

<sup>59</sup> Scope (2017): 'Nearly half of disabled people chronically lonely'. Available at: <a href="https://www.scope.org.uk/press-releases/nearly-half-of-disabled-people-chronically-lonely">https://www.scope.org.uk/press-releases/nearly-half-of-disabled-people-chronically-lonely</a>

<sup>&</sup>lt;sup>60</sup> Merton Council (2018): 'The Merton Story – health and wellbeing in Merton in 2018'. Available at: https://www2.merton.gov.uk/Merton%20Story%20FINAL\_June\_2018.pdf

# 5 Conclusions and action plan

#### 5.1 Conclusion

The EqIA has identified a number of risks, opportunities and potential impacts that could arise for those with protected characteristics, as a result of the CPO and the TSDL. The table below summarises the potential impacts on the different groups of the residents and the proposed mitigation and enhancement measures. Further recommendations have also been provided where appropriate.

Table 5.1: Summary of potential impacts, mitigations and recommendations

Potential impact	Protected characteristic groups affected	Mitigation / enhancement measures in place	Recommendations
Loss of agricultural land currently used for business purposes	Older people	Financial compensation for landowners via private treaty negotiations  Ongoing engagement and meetings with landowners throughout the development and planning process	Produce a user-friendly guide to compensation for landowners that states their rights, how much compensation they are entitled to and steps that they have to take throughout the CPO process.  Have regular conversations with the landowners in order to share timescales and details of the redevelopment, considering their feedback and concerns they may have around loss of income or employment opportunities.
Impact of increased noise exposure and reduced air quality	<ul> <li>Children</li> <li>Older people</li> <li>Pregnant women</li> <li>Disabled people</li> </ul>	Considerate design of the site layout with sufficient landscape buffers in order to reduce exposure of future occupants and users of the site to poor air quality and noise. <sup>61</sup>	Effective management of noise impacts can be achieved through a range of measures including restrictions on appropriate working hours.  Reduced noise pollution can also be achieved through careful handling of materials; utilisation of low impact technologies; and effective use of sound shields.  During the construction period, measures should be implemented to limit the negative impacts of reduced air quality. This could include the development and adoption of a Construction Environmental Management Plan (CEMP), incorporating provisions to screen sites to stop dust spreading and limiting the number of vehicles needed on site at any one time.
Improved housing provision	<ul> <li>Children</li> <li>Older         people</li> <li>Disabled         people</li> <li>People         from BAME         background         s</li> </ul>	The TSDL will provide 1,300 new homes, 30% of which are to be affordable housing.  Sustainable design and construction techniques will be used to ensure homes are energy efficient.	Ensure the provision of appropriate proportion of accessible homes to benefit those with a mobility impairment or who use a wheelchair. Consider implementing a target of 10% accessible homes <sup>62</sup> as part of the TSDL.  Ensure the provision of an appropriate mix of housing (property size, number of bedrooms, housing tenure) that addresses the range of

<sup>&</sup>lt;sup>61</sup> Countryside, 'Tangmere Strategic Development Location – Masterplan Document' (2019). Available at: <a href="https://www.countryside-tangmere.co.uk/downloads/masterplan-document.pdf">https://www.countryside-tangmere.co.uk/downloads/masterplan-document.pdf</a>

<sup>62</sup> Accessible homes would be required to meet Building Regulation requirement M4 (3) 'wheelchair user dwellings', i.e. a home is designed to be wheelchair accessible, or easily adaptable for residents who are wheelchair users.

Potential impact	Protected characteristic groups affected	Mitigation / enhancement measures in place	Recommendations
			local housing needs.
			Keep local residents informed of new housing provision, should they wish to relocate once the TSDL is complete.
Employment opportunities	<ul> <li>Young         people</li> <li>People         from BAME         background         s</li> </ul>	As a direct and indirect result of the development, new jobs will be created for those living in Tangmere and neighbourhood areas.	Develop a range of suitable proposals that maximise the employment, apprenticeship and training opportunities created by the development, for local residents, both at the construction stage and after the development is finished.
			Add contract clauses that specify a certain proportion of the construction workforce is drawn from the local area and offer opportunities for work-based training, such as apprenticeships.
			Consider adding small workshop spaces alongside retail units, in order to provide a variety of employment opportunities for new and existing residents.
Access to open public space and green space	<ul><li>Older people</li><li>Disabled people</li></ul>	An increase in the quantity of green space including 2.1ha allotments, 0.8ha for a community orchard and formal sports provision.	Ensure that improvements to public space and green space appropriately consider best practice in accessible design, that would benefit older and disabled people, including those with mobility and sensory impairments.
			Consider involving local schools in the running of allotments to encourage outdoor learning.
Access to a better active travel network	<ul><li>Children</li><li>Younger people</li><li>Working age people</li></ul>	A network of pedestrian and cycle links, including off-site cycleway improvements, will be developed as part of the	Ensure that improvements to active travel infrastructure appropriately consider best practice in accessible design, that would benefit disabled people, including those with mobility and sensory impairments.
	<ul><li>Disabled people</li><li>People who are deprived</li></ul>	TSDL.	Traffic-free and segregated cycle paths and footpaths would make journeys much safer for those on foot or bike by separating them from traffic entirely.
	BAME groups		Where cyclists and pedestrians have to share the road with traffic, it is essential that traffic is slowed down.
		Make cycling more economically accessible through initiatives such as recycled/pool bikes, empowering members of the local community to help plan and deliver such initiatives.	
			Consider including plans for TSDL to be better integrated with the local public transport network, encouraging sustainable transport use.
			Consider introducing a new 20mph speed limit both in the existing village and the new TSDL.
Access to social infrastructure and community resources	<ul><li>Older people</li><li>Disabled people</li></ul>	The TSDL will provide a new community centre.	Ensure that the community centre provides adequate space for community-based activities, with consideration given to provision of events for older and disabled people.

Source: Mott MacDonald, 2020

#### 5.2 Action Plan

The following action plan seeks to establish activities and responsibilities to continue to identify and address equality issues where they arise.

**Table 5.2: Action Plan** 

Table 5.2. Action Flan		
Action	Responsibility	Implementation and timing
Ensure continued engagement with landowners and all those who have a land interest in the TSDL about the CPO Process and planning permission, including;	Chichester District Council Countryside Properties	Information sessions and meetings to be continued to be scheduled with landowners and/or their appointed representatives.  All information should be shared in a
<ul> <li>A review and update of information available on the dedicated website</li> </ul>		transparent manner. Any new equality issues that arise
<ul> <li>Additional development update and engagement meetings.</li> </ul>		as a result of the engagement that are not identified in this document should be flagged.
Consideration should be given to ensuring all information is provided in appropriate formats and languages to suit different needs where required.		Each task should be assigned to a responsible party.
Ensure continued engagement with the local community and residents including;	Countryside Properties to coordinate in consultation with Chichester District Council	Programme of future engagement events to be kept under review by Countryside in consultation with
<ul> <li>Additional development update and engagement meetings</li> </ul>		Chichester District Council, and the consultation website to be kept
<ul> <li>Development update and consultation events</li> </ul>		updated accordingly as the CPO, planning and development process progresses.
<ul> <li>Information sessions on specific topics affecting local community stakeholders</li> </ul>		All information should be shared in a transparent manner.
Consideration should be given to ensuring all information is provided in appropriate formats and languages to suit different needs.		Any new equality issues that arise as a result of the engagement that are not identified in this document are flagged.
Create a strategy that highlights the responsible parties' commitment to supporting employment in the local area as a result of the redevelopment.	Countryside Properties Chichester District Council	Following the submission of the planning application for the TSDL, the responsible parties should develop a range of suitable proposals that maximise the employment, apprenticeship and training opportunities created by the development, for local residents and from neighbourhood area.
Create a strategy to manage effectively the noise and air pollution impacts during the construction works.	Countryside Properties Chichester District Council	Before and during the construction period, measures should be implemented to limit the negative impacts of noise and reduced air quality.
		This could include the development and adoption of a CEMP, which should be made publicly available and accessible to all.

Action	Responsibility	Implementation and timing
		assigned.
Engage with local residents and keep them informed of new housing provision, should they wish to relocate once the TSDL is complete.	Countryside Properties Chichester District Council	Regular sessions of engagement with local residents should take place at different stages of the development.  A responsible party should be assigned.
Produce a strategy to make active travel a priority and promote it as a positive option, creating a safe and accessible to all network.	Chichester District Council	The Local Planning authority should devise and implement such policies that maximise the potential of active and sustainable travel, with consideration given to public transport incorporated in the scheme.  A responsible party should be assigned.
Ensure that the community centre provides adequate space for community-based activities, with consideration given to provision of events for older and disabled people.	Countryside Properties Chichester District Council	The responsible parties should decide as soon as possible the provision of a new or an enhanced community centre, its design and the timescale of its delivery, in consultation with Tangmere Parish Council.

# **Appendices**

A.	Bibliography	33
B.	Demographic mapping	35

# A. Bibliography

- 1. Age UK (2018): 'All the Lonely People'
- 2. Asthma UK (2019) Pollution
- 3. British Heart Foundation (no date): 'Air pollution and cardiovascular disease'
- 4. Chichester District Council (2015) 'Chichester Local Plan: Key Policies 2014-2029'
- 5. Chichester District Council (2015) 'Chichester Local Plan: Key Policies 2014-2029 (page 40, 49, 60 and 114 for each policy)
- 6. Chichester District Concil (2019): 'Tangmere Strategic Development Location Draft EqlA'
- 7. Countryside (2019) 'Tangmere Strategic Development Location Masterplan Document'
- 8. Dadvand, P. Wright, J. Martinez, D. Basagana, X. McEachan, R.R.C. Cirach, M. Gidlow, C.J. De Hoogh, K. Grazuleviciene, R. and Nieuwenhuijsen, M.J. (2014) Inequality, green spaces, and pregnant women: roles of ethnicity and individual and neighbourhood socioeconomic status.
- 9. Department for Business, Energy and Industrial Strategy (2018): 'Fuel Poverty'.
- 10. Department for Environmental Food and Rural Affairs (2013): 'Guide to UK Air Pollution Information Resources'.
- 11. Edward C. Melhuish, Institute for the Study of Children, Families & Social Issues, Birkbeck, University of London, 'A literature review of the impact of early years provision on young children, with emphasis given to children from disadvantaged backgrounds'
- 12. EY Foundation (2016): 'The employment landscape for young people in the UK'.
- 13. Fields in Trust. (2018); Revaluing Parks and Green Spaces: 'Measuring their economic and wellbeing value to individuals'
- 14. Flint E, Cummins S, Sacker A. 'Associations between active commuting, body fat, and body mass index: population based, cross sectional study in the United Kingdom.'
- Gallo, W. T., Bradley, E. H., Falba, T. A., Dubin, J. A., Cramer, L. D., Bogardus Jr, S. T., & Kasl, S. V. (2004). Involuntary job loss as a risk factor for subsequent myocardial infarction and stroke: findings from the Health and Retirement Survey. American journal of industrial medicine, 45(5), 408-416
- 16. Global Partnership for Education (no date): 'Benefits of Education'.
- 17. Government Equalities Office (2018): 'Trans People in the UK'.
- 18. Graham, H et al (2018): 'The experiences of everyday travel for older people in rural areas: A systematic review of UK qualitative studies'.
- 19. McEachan, R.R. Prady, S.L. Smith, G. Fairley, L. Cabieses, B. Gidlow, C. Wright, J Dadvand, P. Van Gent, D and Nieuwenhuijsen, M.J. (2016) The association between green space and depressive symptoms in pregnant women: moderating roles of socioeconomic status and physical activity.
- 20. Hartig, T. Mang, M. Evans, G.W (1991) 'Restorative effects of natural environment experiences'
- 21. House of Commons Women and Equalities Committee (2017): 'Building for Equality: Disability and the Built Environment'. Available at: https://publications.parliament.uk/pa/cm201617/cmselect/cmwomeq/631/631.pdf
- 22. Joseph Rowntree Foundation (2015): 'Ethnic Minority Disadvantage in The Labour Market'.
- 23. Joseph Rowntree Foundation, 'Housing options and solutions for young people in 2020" (2012)
- 24. Leeds University Business School (2004): 'The Economic and Social Impact of Redundancies from Corus and Allied Steel and Wire in Wales'
- 25. Legislation UK (1990) Town and Country Planning Act 1990

- 26. Marmot Review Team (2011) 'The Health Impacts of Cold Homes and Fuel Poverty'. London: Department of Epidemiology and Public Health, University College London.
- 27. Matt Barnes, Carl Cullinane, Sara Scott and Hannah Silvester, People living in bad housing numbers and health impacts (2013)
- 28. Merton Council (2018): 'The Merton Story health and wellbeing in Merton in 2018'.
- 29. Ministry of Housing, Communities & Local Government (2019) Guidance on Compulsory purchase process and The Crichel Down Rules
- 30. My Community (2017): 'Community hubs for local services'.
- 31. Nation Children's Bureau (2007): 'Free Play in Early Childhood'
- 32. National Children's Bureau (2016): 'Housing and the health of young children: Policy and evidence briefing for the VCSE sector'.
- 33. Public Health England (2016) Health matters: getting every adult active every day.
- 34. Richardson, C., Faulkner, G., McDevitt, J., Skrinar, G., Hutchinson, D., Piette, J. (2005) Integrating physical activity into mental health services for persons with serious mental illness.
- 35. Royal College of Physicans (2016): 'Every breath we take: the lifelong impact of air pollution'
- 36. Runnymede Trust (2016) 'Ethnic Inequalities in London: Capital For All'.
- 37. Scope (2017): 'Nearly half of disabled people chronically lonely'.
- 38. Scope (2018): 'Out in the cold'.
- 39. Scope (undated) 'Challenging behaviour'
- 40. Source: Office for National Statistics (2017)
- 41. Tangmere Parish Council (2016) 'Tangmere Neighbourhood Plan 2014-2029'.
- 42. The Housing and Ageing Alliance. (2013). 'Policy Paper: Health, Housing and Ageing'
- 43. The Poverty Site (2017).
- 44. Transport for London (2011): 'What are the barriers to cycling amongst ethnic minority groups and people from deprived backgrounds?'.
- 45. Verplanken B, Walker I, Davis A, Jurasek M. (2008) 'Context change and travel mode choice: combining the habit discontinuity and self-activation hypotheses.'
- 46. We are Cycling UK (2017): 'What is inclusive cycling?'
- 47. WHO (2017) Health co-benefits of climate change mitigation -Transport sector
- 48. World Health Organisation (2011): 'Burden of disease from environmental noise Quantification of healthy life years lost in Europe'.

# **B.** Demographic mapping

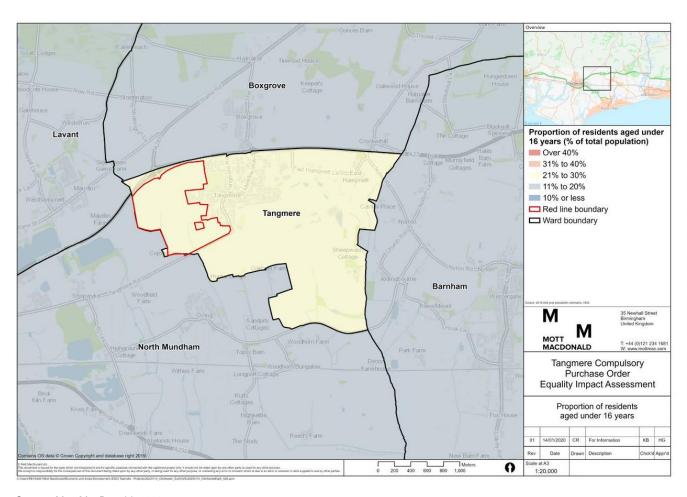
#### **B.1** Tangmere Strategic Development Location demographic mapping

The maps below provide a wider, contextual demographic profile of the Site and its surrounding area.

#### B.2 Age

#### B.2.1 Children aged 0-15

Figure 5.1: Proportion of total population aged 0-15

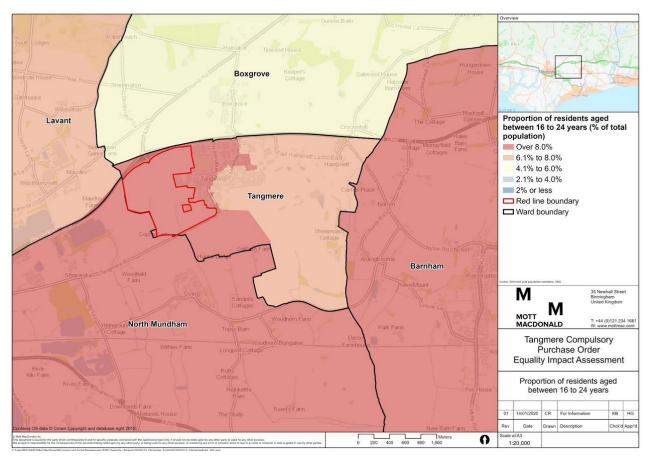


Source: Mott MacDonald, 2020

Figure 5.1 shows that the proportion of children aged under 16 within the RLB is the same as Tangmere at 21% to 30% of the total population. Tangmere has a higher proportion of this age group when compared to the surrounding area.

#### B.2.2 Young people aged 16-24

Figure 5.2: Proportion of total population aged 16-24

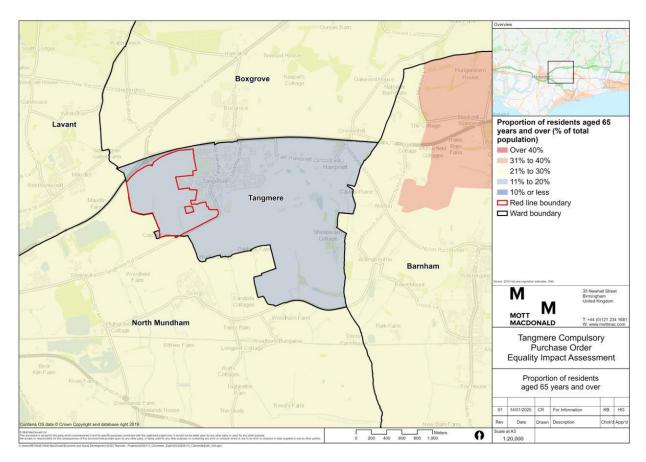


Source: Mott MacDonald, 2020

Figure 5.2 shows that the proportion of young people aged 16 to 24 within the RLB is over 8% of the total population. This is in line with the rest of west Tangmere, North Mundham and Barnham, but higher than east Tangmere, Boxgrove and Lavant.

#### B.2.3 Older people aged 65 and over

Figure 5.3: Proportion of total population aged 65 and over

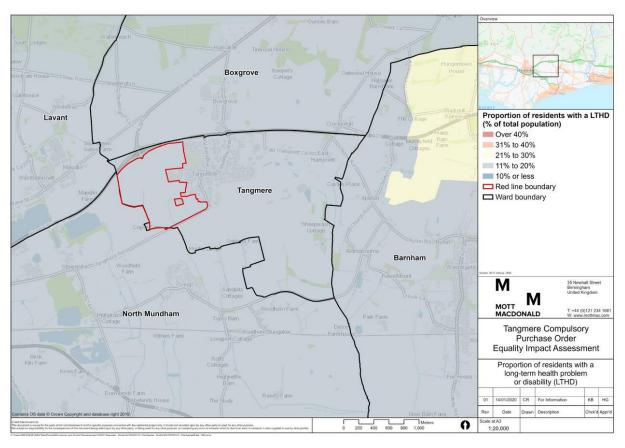


Source: Mott MacDonald, 2020

Figure 5.3 shows that the proportion of older people aged 65 and over within the RLB is between 11% and 20% of the total population. This is in line with Tangmere, but lower than Lavant, North Mundham, Barham and Boxgrove.

#### **B.3** Disability

Figure 5.4: Proportion of total residents with a long-term health problem or disability

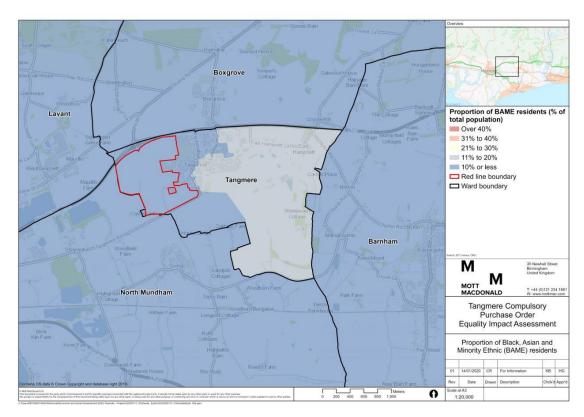


Source: Mott MacDonald, 2020

Figure 5.4 shows that the proportion of residents with a long-term health problem or disability is between 11% and 20% of the total population. This is in line with Tangmere and the wider surrounding area.


#### **B.4** Race and ethnicity

Figure 5.5: Proportion of total residents who are from a Black, Asian or minority ethnic (BAME) background



Source: Mott MacDonald, 2020

Figure 5.5 shows that the proportion of residents who are from a BAME background is 10% or less of the total population in the west of Tangmere. This is in line with surrounding areas.





# **Tangmere Strategic Development Location Compulsory Purchase Order**

**Equality Impact Assessment addendum** 

Project: Tangmere Strategic Development Location Compulsory Purchase Order: Equality

Impact Assessment COVID-19 addendum

Our reference: 420692 Your reference: PLS002920

Prepared by: Hannah Grounds Date: July 2020

Approved by: James Beard Checked by: Cristina Cojocaru

**Subject:** Equality Impact Assessment addendum

#### 1 Overview

#### 1.1 Introduction

In February 2020, Mott MacDonald undertook an Equality Impact Assessment (EqIA) for the making of the Chichester District Council (Tangmere) Compulsory Purchase Order 2020 ('the CPO'). The CPO is a key tool in the delivery of housing and other development upon land at Tangmere, referred to within Chichester District Council's ('the Council') Local Plan as the Tangmere Strategic Development Location (TSDL).

Following submission of the EqIA, the Council secured resolution to make use of compulsory purchase powers to enable the TSDL scheme. However, in March 2020, the COVID-19 pandemic resulted in the Council's decision to temporarily suspend work on the CPO. The Council's primary concern was its inability to satisfy legal requirements to have a set of hard copy scheme documents available for public inspection at the Council offices.

In May 2020, in response to the COVID-19 pandemic, the Ministry of Housing, Communities & Local Government (MHCLG) published guidance for acquiring authorities on compulsory purchase matters. The guidance enables Councils to continue with its CPO powers, providing certain protocols are adhered to. As a result, the Council and its development partner (Countryside Properties (UK) Ltd) have determined that it would be appropriate to recommence work on the TSDL CPO.

This report provides a high-level equalities analysis of the recently published government guidance on CPO during the COVID-19 pandemic, acting as an addendum to the previous TSDL EqIA. The report is designed to assist the Council in appropriately considering the guidance, and continue to implement appropriate measures, so that the CPO process remains as accessible and inclusive to all as is possible.

<sup>&</sup>lt;sup>1</sup> Ministry of Housing, Communities & Local Government (2020): 'Coronavirus (COVID-19): compulsory purchase guidance'. Available at: <a href="https://www.gov.uk/guidance/coronavirus-covid-19-compulsory-purchase-guidance">https://www.gov.uk/guidance/coronavirus-covid-19-compulsory-purchase-guidance</a>

### 1.2 COVID-19 compulsory purchase order guidance

The following table provides an overview of the Government COVID-19 CPO guidance<sup>2</sup>:

Table 1.1 Government COVID-19 CPO guidance overview

COVID-19 CPO Guidance	Overview
Service of documents	If any documents are required to be 'served' under the Acquisition of Land Act 1981, they must be delivered personally to the designated address, or via post using recorded delivery. In line with current public health guidance, Royal Mail are not capturing customer signatures upon delivery. Instead, the name of the customer in receipt of the document(s) sent using recorded delivery will be logged. This method continues to meet requirements in section 6(1) of the Act.
Time periods for responses	Under the guidance, acquiring authorities are encouraged to consider increasing time periods for people to respond when requesting information about interests in land to be acquired. A longer time frame also ensures there is adequate time to submit objections to CPO, should this be necessary. The extended time frame may be particularly beneficial to those self-isolating as a result of the pandemic and therefore unable to reach a post box.
Making documents available for inspection	Under the Acquisition of Land Act 1981, acquiring authorities must name a place within the locality of the CPO where a copy of the order and map can be inspected. These documents must be available for a CPO after it has been made, and again once it has been confirmed.
	However, as a result of COVID-19, the Government considers publication of the order and map online by the acquiring authority as sufficiently fulfilling these criteria. To ensure enough notice is provided that a CPO has been made, and to mitigate the risk of prejudicing the interests of those without access to the internet, acquiring authorities should ensure details are provided for individuals to request hard copies of the order and map. Should social distancing restrictions be sufficiently eased, inspection of the order and map should once again be allowed in person via a building or office in the CPO locality.
	To ensure documents are sufficiently served under the Acquisition of Land Act 1981, the guidance highlights that acquiring authorities may seek alternative addresses (such as email addresses or alternative properties) to serve notices. This is particularly beneficial where qualifying persons might have trouble receiving notices at their primary address, for example where a business is temporarily closed. Acquiring authorities should also consider whether it is appropriate to increase deadlines for CPO objections as a result of the current climate.
Return of documents to acquiring authorities	Where it is necessary for the Planning Casework Unit (PCU) within the MHCLG to return CPO documents to acquiring authorities, and where it is not possible for this to be done electronically, PCU will make contact with the acquiring authority to agree where documents should be sent.
Decisions remitted back to acquiring authorities	Where CPOs are sent back to acquiring authorities, notices should be sent via email and post to the confirming authority. Where possible, decisions will be sent electronically, with hard copies following soon after. However, there may be delays with this process.
Dealing with claimants	Acquiring authorities should act responsibly with both residential and business claimants, particularly with the timing of vesting orders and compensation. In line with the Government's wider guidance on evictions during the COIVD-19 pandemic, no unduly evictions of residents should take place during this period.
	The guidance reminds acquiring authorities of section 52 of the Land Compensation Act 1973, and that timely payments are made to claimants. The Act states that an advance payment of compensation must be paid at any time after the compulsory acquisition has been authorised and; must be paid on accordance with the deadlines in section 52(4).

<sup>&</sup>lt;sup>2</sup> Ministry of Housing, Communities & Local Government (2020): 'Coronavirus (COVID-19): compulsory purchase guidance'. Available at: <a href="https://www.gov.uk/guidance/coronavirus-covid-19-compulsory-purchase-guidance">https://www.gov.uk/guidance/coronavirus-covid-19-compulsory-purchase-guidance</a>

Source: Ministry of Housing, Communities & Local Government, 2020

#### 1.3 Potential equality effects associated with COVID-19 CPO guidance

The above guidance highlights a number of changes to compulsory purchase matters that acquiring authorities must adhere to. From an equalities perspective, the following matters may give rise to effects that are more likely to impact those with characteristics protected under the Equality Act, 2010:

- CPO documentation being made available online for inspection;
- The potential for CPO documents to be made available in person, should social distancing restrictions be sufficiently eased; and
- The potential for acquiring authorities to increase time periods for people to respond when requesting information and when submitting objections to CPO.

Literature that identifies how the above matters may impact protected characteristic groups is explored in section two of this report.

### 2 Evidence and analysis

The following section considers current experiences and challenges that may arise for different protected characteristic and socio-economic groups as a result of Government COVID-19 CPO guidance.

#### 2.1 Digital access

The Government COVID-19 CPO guidance states that publication of the order and map online by the acquiring authority sufficiently fulfils the criteria under the Acquisition of Land Act 1981.<sup>3</sup> However, many protected characteristic groups face digital exclusion, and may therefore experience barriers to accessing CPO documents in this format.

Living in a digital age, where technological advances become increasingly important for connecting with others and accessing information and services, digital inequalities tend to replicate and reinforce existing inequalities by sex, age, race, educational background, geography and disability.<sup>4</sup> Digitally excluded people can also lack a voice and visibility in the modern world, as government services and democracy increasingly move online.<sup>5</sup>

Research carried out by the Office for National Statistics (ONS) showed that in 2018 there were 5.3 million adults in the UK, or 10% of the adult UK population, who have either never used the internet or have not used it in the last three months. With regards to the South East population, 86% (compared to 79% UK average) have the five basic digital skills<sup>6</sup> and only 5% of the population have zero basic digital skills.<sup>7</sup>

<sup>&</sup>lt;sup>3</sup> Ministry of Housing, Communities & Local Government (2020): 'Coronavirus (COVID-19): compulsory purchase guidance'. Available at: <a href="https://www.gov.uk/quidance/coronavirus-covid-19-compulsory-purchase-quidance">https://www.gov.uk/quidance/coronavirus-covid-19-compulsory-purchase-quidance</a>

<sup>&</sup>lt;sup>4</sup> ONS (2019) 'Exploring the UK's digital divide' Available at:

https://www.ons.gov.uk/peoplepopulationandcommunity/householdcharacteristics/homeinternetandsocialmediausage/articles/exploringtheuksdigitaldivide/2019-03-04

 $<sup>^{5}\,</sup>Good\,Thinks\,Foundation,\,'Digital\,Inclusion'\,(no\,\,date).\,\,Available\,\,at:\,\,\underline{https://www.goodthingsfoundation.org/areas-of-work/digital-inclusion}$ 

<sup>&</sup>lt;sup>6</sup> 'The Essential Digital Skills Framework' (2018) defines the skills needed to safely benefit from, participate in and contribute to the digital world of today and the future. These are: communicating; handling information and content; transacting; problem solving; and being safe and legal online.

<sup>&</sup>lt;sup>7</sup> ONS (2019) 'Exploring the UK's digital divide' Available at:

https://www.ons.gov.uk/peoplepopulationandcommunity/householdcharacteristics/homeinternetandsocialmediausage/articles/exploringtheuksdigitaldivide/2019-03-04

#### 2.1.1 Age: Older people

Evidence suggests that **older people** tend to choose familiar formats, such as newspapers, TV or radio, to access information, and are therefore not as likely as younger people to be users of new technology.<sup>8</sup> Since 2011, adults over the age of 65 have consistently made up the largest proportion of the adult internet non-users, and over half of all adult internet non-users were over the age of 75 years in 2018. In the same year, 76% of those with zero basic digital skills were aged over 65 years. Similarly, 84% of those over the age of 60 years said that nothing could help them get online, illustrating a lack of inclination particularly prevalent among the older age group.<sup>9</sup>

The ways in which the internet is accessed also varies with age. In 2018, 77% of adults in Great Britain reported accessing internet "on the go" (referring to accessing the internet away from home or work, for example via a smartphone or tablet). However, this proportion declines with age, with 69% of those aged 55 to 64 years accessing the internet on-the-go, and 39% of those over the age of 65 years.<sup>10</sup>

Previous research in the UK has identified that the combination of **higher ages and lower social grades** multiplies the level of digital exclusion. People who are both over 65 and from the DE social class<sup>11</sup> account for 28% of all people without internet access, a figure four times higher than any other combination.<sup>12</sup>

Although research suggests that older people are one of the most **willing groups to engage** and be a part of their community, and have some of the highest civic and political participation rates,<sup>13</sup> they are amongst those who are more likely to experience challenges accessing CPO documents online. This group may therefore be disproportionately affected by the recent COVID-19 Government CPO guidance.

#### 2.1.2 Disabled people

Across all age groups, **disabled** adults make up a large proportion of adults who do not use the internet. Evidence shows that in 2018, 23% of disabled adults did not use the internet, compared to just 6% of non-disabled people.<sup>14</sup>

A report published by Ofcom has also revealed that 38% of **disabled people** who are not using the internet find that the internet does not interest them, while 5% of those not using the internet felt that their disability prevented them from doing so. In the same report, it is identified that only 53% of disabled people have access to a smartphone, compared with 81% of non-disabled people. For disabled people with internet access, **visually impaired** people are the most likely to experience difficulty whilst using a mobile phone, tablet or accessing websites on the internet.<sup>15</sup>

<sup>8</sup> Age Concern (no date) 'Introducing another World: older people and digital inclusion' Available at: <a href="https://www.ageuk.org.uk/Documents/EN-GB/For-professionals/Computers-and-technology/140">https://www.ageuk.org.uk/Documents/EN-GB/For-professionals/Computers-and-technology/140</a> 0809 <a href="https://www.ageuk.org.uk/Documents/EN-GB/For-professionals/Computers-and-technology/140">https://www.ageuk.org.uk/Documents/EN-GB/For-professionals/Computers-and-technology/140</a> 0809 <a href="https://world.computers-and-technology/140">https://www.ageuk.org.uk/Documents/EN-GB/For-professionals/Computers-and-technology/140</a> 0809 <a href="https://world.computers-and-technology/140">https://www.ageuk.org.uk/Documents/EN-GB/For-professionals/Computers-and-technology/140</a> 0809 <a href="https://world.computers-and-technology/140">https://www.ageuk.org.uk/Documents/EN-GB/For-professionals/Computers-and-technology/140</a> 0809 <a href="https://world.computers-and-technology/140">https://www.ageuk.org.uk/Documents/EN-GB/For-professionals/Computers-and-technology/140</a> of the professional of the professio

<sup>&</sup>lt;sup>9</sup> ONS (2019) 'Exploring the UK's digital divide' Available at: <a href="https://www.ons.gov.uk/peoplepopulationandcommunity/householdcharacteristics/homeinternetandsocialmediausage/articles/exploringtheuksdigitaldivide/2019-03-04">https://www.ons.gov.uk/peoplepopulationandcommunity/householdcharacteristics/homeinternetandsocialmediausage/articles/exploringtheuksdigitaldivide/2019-03-04</a>

<sup>10</sup> ONS (2019) 'Exploring the UK's digital divide' Available at:

https://www.ons.gov.uk/peoplepopulationandcommunity/householdcharacteristics/homeinternetandsocialmediausage/articles/exploringtheuksdigitaldivi

<sup>&</sup>lt;sup>11</sup> Approximated Social Grade with its six categories A, B, C1, C2, D and E is a socio-economic classification produced by the ONS by applying an algorithm developed by members of the MRS Census & Geodemographics Group. DE social grade covers semi-skilled & unskilled manual occupations, unemployed and lowest grade occupations.

<sup>&</sup>lt;sup>12</sup> Age Concern (no date) 'Introducing another World: older people and digital inclusion' Available at: <a href="https://www.ageuk.org.uk/Documents/EN-GB/For-professionals/Computers-and-technology/140">https://www.ageuk.org.uk/Documents/EN-GB/For-professionals/Computers-and-technology/140</a> 0809 introducing another world older people and digital inclusion 2009 pro.pdf?dtrk=true

<sup>&</sup>lt;sup>13</sup> Age UK (no date). 'Engaging with Older People evidence review'. Available at: <a href="https://www.ageuk.org.uk/documents/en-gb/for-professionals/evidence\_review\_engaging\_with\_older\_people.pdf?dtrk=true">https://www.ageuk.org.uk/documents/en-gb/for-professionals/evidence\_review\_engaging\_with\_older\_people.pdf?dtrk=true</a>

<sup>14</sup> Iriss (2020): 'Digital inclusion, exclusion and participation'. Available at: <a href="https://www.iriss.org.uk/resources/esss-outlines/digital-inclusion-exclusion-and-participation">https://www.iriss.org.uk/resources/esss-outlines/digital-inclusion-exclusion-and-participation</a>

<sup>&</sup>lt;sup>15</sup> Ofcom (2018): 'Access and Inclusion 2018: Consumers' experiences in communications markets' Available at: <a href="https://www.ofcom.org.uk/">https://www.ofcom.org.uk/</a> data/assets/pdf\_file/0018/132912/Access-and-Inclusion-report-2018.pdf

The **design of digital devices**, services and content is greatly important for disabled people. Here, visual and hearing impairments may create barriers to usage, as well as physical dexterity that can cause difficulties while using a mouse and keyboard. When online, the complicated presentation of information, use of too many colours and the size and layout of text may also be challenging for some disabled people.<sup>16</sup>

#### 2.1.3 Race: People from some BAME communities

In the 2011 census, people from Bangladeshi ethnic backgrounds were the group most likely to not speak English well or at all. Women from BAME backgrounds were also more likely to not be able to speak English well, for example 60% of those who could not speak English well were female (Pakistani and Bangladeshi women were five times more likely than their male counterparts to speak no English at all).<sup>17</sup>

Research suggests that English is the most commonly used language on the internet, followed by Chinese, Spanish and Arabic.<sup>18</sup> Not having a high level of English proficiency may therefore act as a barrier as information is predominantly communicated and represented in English online.

#### 2.1.4 Sex: Women

Although the number of internet non-users has been continuously declining, in 2018, 58% (3.1 million) of these were **women**. A disparity between men and women in digital skills also exists, with 61% of people who had zero basic digital skills in 2018 being women.<sup>19</sup>

#### 2.1.5 Deprivation: Low-income groups

Research published by ONS has illustrated that among working age adults, a higher proportion of **economically inactive** (22.3%) people are internet non-users when compared to those with other economic activities.<sup>20</sup> The cost of devices and connectivity is an important factor preventing many people from accessing the internet. Customers without the means to buy data are finding themselves facing social isolation with no means of communicating with the outside world if they need to isolate themselves during a pandemic.

As the government increasingly moves its services to self-serve channels, significant numbers of people who are unable to move online, or who are not computer-literate, may miss out on government services. People who are digitally excluded are likely to be disproportionately heavy users of government services, as nearly half of those seeking help on tax and tax credit issues do not have access to a computer.<sup>21</sup>

#### 2.2 Social distancing

The Government COVID-19 CPO guidance highlights the potential for CPO documents to be made available in person, should social distancing restrictions be sufficiently eased. However, social distancing measures

<sup>16</sup> Iriss (2020): 'Digital inclusion, exclusion and participation'. Available at: <a href="https://www.iriss.org.uk/resources/esss-outlines/digital-inclusion-exclusion-and-participation">https://www.iriss.org.uk/resources/esss-outlines/digital-inclusion-exclusion-and-participation</a>

<sup>17</sup> Office for National Statistics (2018) 'English language skills'. Available at: <a href="https://www.ethnicity-facts-figures.service.gov.uk/uk-population-by-ethnicity/demographics/english-language-skills/latest">https://www.ethnicity-facts-figures.service.gov.uk/uk-population-by-ethnicity/demographics/english-language-skills/latest</a>

<sup>18</sup> Young, H. (no date): 'The digital language divide: how does the language you speak shape your experience on the internet?'. Available at: <a href="http://labs.theguardian.com/digital-language-divide/">http://labs.theguardian.com/digital-language-divide/</a>

<sup>&</sup>lt;sup>19</sup> ONS (2019) 'Exploring the UK's digital divide' Available at: <a href="https://www.ons.gov.uk/peoplepopulationandcommunity/householdcharacteristics/homeinternetandsocialmediausage/articles/exploringtheuksdigitaldivide/2019-03-04">https://www.ons.gov.uk/peoplepopulationandcommunity/householdcharacteristics/homeinternetandsocialmediausage/articles/exploringtheuksdigitaldivide/2019-03-04</a>

<sup>&</sup>lt;sup>20</sup> ONS (2019) 'Exploring the UK's digital divide' Available at: <a href="https://www.ons.gov.uk/peoplepopulationandcommunity/householdcharacteristics/homeinternetandsocialmediausage/articles/exploringtheuksdigitaldivide/2019-03-04">https://www.ons.gov.uk/peoplepopulationandcommunity/householdcharacteristics/homeinternetandsocialmediausage/articles/exploringtheuksdigitaldivide/2019-03-04</a>

<sup>21</sup> Poverty and social exclusion (no date), 'Growing problem of digital exclusion'. Available at: <a href="https://www.poverty.ac.uk/report-social-exclusion-disability-older-people/growing-problem-'digital-exclusion'">https://www.poverty.ac.uk/report-social-exclusion-disability-older-people/growing-problem-'digital-exclusion'</a>

are likely to be required for a prolonged period, even once pandemic lockdown requirements have been substantially eased. Research suggests that the act of social distancing can create challenges for some protected characteristic groups.

#### 2.2.1 Age: children

**Families with children** may experience challenges with social distancing measures due to the requirement to stay a set distance away from those from other households. Those with young children and larger families may find social distancing particularly challenging. Evidence shows that, due to cultural and economic differences, some **ethnic groups** tend to have larger families than others. On average, Pakistani, Bangladeshi and Black African households include more children when compared to other ethnicities.<sup>22</sup>

#### 2.2.2 Disabled people

The charity Fight for Sight conducted a survey to explore the impact that COVID-19 is having on those with **visual impairments**. Two in five respondents with significant sight loss reported that they experienced difficulties following social distancing guidelines.<sup>23</sup> The charity has also highlighted concerns around maintaining social distancing and individuals with a **guide dog**. Such individuals can experience challenges as guide dogs have not been trained to socially distance, and individuals often cannot see others well enough to move away. Those with visual impairments are also less likely to notice measures that have been implemented, such as one-way systems, and therefore rely on staff presence for assistance. As lockdown restrictions have eased, public spaces have become busier and social distancing has become increasingly difficult. As a result, those who have a guide dog have started to feel more vulnerable, at risk and uncomfortable in public spaces.<sup>24</sup>

Social distancing can also be challenging for those with **reduced mobility**, particularly **wheelchair users**. In public spaces, the width of areas (such as pavements, waiting areas and supermarket aisles) are often not wide enough for two people to pass at the required two metre distance. This becomes increasingly challenging when one of the individuals is a wheelchair user. Cluttering, such as street furniture, and tables and chairs, also make spaces narrower and less accessible to those in a wheelchair. The queues that are generated outside premises as a result of social distancing can also be a challenge for those with reduced mobility. For sanitation and hygiene reasons, chairs are often not provided at intervals throughout the queue meaning people do not have a place to rest. Consequently, those with reduced mobility may end up standing for prolonged periods of time.<sup>25</sup> As the predominant form of disability in older age is a problem with levels of mobility,<sup>26</sup> the above barriers are likely to be disproportionately experienced by **older people**.

For **autistic** people and those with a **learning disability**, the pandemic is more likely to cause confusion, fear and additional challenges. There may be the need for detailed planning before a journey or activity is carried out as people who belong to these groups are often used to specific routines and can be unsettled by change. Individuals may have difficulty understanding rules around social distancing and infection control

<sup>&</sup>lt;sup>22</sup> Resolution Foundation (2017): 'Diverse outcomes: Living standards by ethnicity'. Available at: <a href="https://www.resolutionfoundation.org/app/uploads/2017/08/Diverse-outcomes.pdf">https://www.resolutionfoundation.org/app/uploads/2017/08/Diverse-outcomes.pdf</a>

<sup>&</sup>lt;sup>23</sup> Fight for Site (2020): 'Survey shows serious impact of lockdown on people with sight loss'. Available at: <a href="https://www.fightforsight.org.uk/news-and-articles/articles/news/cancelled-eye-surgeries-during-lockdown-putting-partially-sighted-people-at-risk-of-permanent-sight-loss/">https://www.fightforsight.org.uk/news-and-articles/news/cancelled-eye-surgeries-during-lockdown-putting-partially-sighted-people-at-risk-of-permanent-sight-loss/</a>

<sup>&</sup>lt;sup>24</sup> Fight for Sight (2020): 'London guide dog user highlights issues social distancing is causing people with sight loss'. Available at: <a href="https://www.fightforsight.org.uk/news-and-articles/articles/supporter-stories/london-guide-dog-user-highlights-issues-social-distancing-is-causing-people-with-sight-loss/">https://www.fightforsight.org.uk/news-and-articles/articles/supporter-stories/london-guide-dog-user-highlights-issues-social-distancing-is-causing-people-with-sight-loss/</a>

<sup>25</sup> Disability Action Yorkshire (2020): '6 top tips for accessible social distancing'. Available at: <a href="https://www.disabilityactionyorkshire.org.uk/news/articles/6-top-tips-for-accessible-social-distancing/">https://www.disabilityactionyorkshire.org.uk/news/articles/6-top-tips-for-accessible-social-distancing/</a>

<sup>&</sup>lt;sup>26</sup> Age UK (2016): 'Diversity in older age – Disability'. Available at: <a href="https://www.ageuk.org.uk/globalassets/age-uk/documents/reports-and-publications/reports-and-briefings/equality-and-human-rights/rb">https://www.ageuk.org.uk/globalassets/age-uk/documents/reports-and-publications/reports-and-briefings/equality-and-human-rights/rb</a> may16 cpa rapid review diversity in- older age disability.pdf

measures, further heightening anxieties and confusion. Explaining the guidelines in simple terms can be helpful, but the constant revising of social distancing measures creates a further challenge for this group.<sup>27</sup>

For people with **anxiety** and **depression** or diagnosed with dementia, social distancing could have a severe impact in exacerbating such conditions. There is also a real danger that social distancing may turn into 'social isolation' for those without a strong network of family and friends and a way to connect to others outside the home, such as digital technology.<sup>28</sup>

Social distancing has resulted in many locations allowing just one person per household or group to enter at once. However, some disabled people require a **companion with them for assistance**. Disability charities have urged organisations to be considerate of the needs of disabled users, and to act with discretion when allowing them to enter and exit buildings and public spaces.<sup>29</sup>

#### 2.3 Leaving the home

Throughout the pandemic, the Government has advised clinically vulnerable individuals to shield.<sup>30</sup> Although shielding guidance is gradually being relaxed, with individuals now able to leave their home with precaution, many will still feel at risk. As a result, even if social distancing measures are sufficiently eased and CPO documents are made available for inspection in person, some groups may still feel uncomfortable leaving the home to do so.

#### 2.3.1 Age: older people

In the UK, almost nine million people over the age of 70 were advised by the Government to 'strictly adhere' to social distancing rules, only leaving their home for essential purposes. Despite major efforts across the public and voluntary sectors and local communities, many **older people** have struggled to get the support they need throughout the pandemic. Age UK have reported an increase in calls from older people who are very worried about the virus, with some too fearful to leave the house for essential supplies. Some older people have highlighted that they are confused by Government guidance, and that their usual support networks are unable to operate because of the virus, meaning they are unable to leave the house.<sup>31</sup> This may impact the likelihood of older people leaving their home to visit copies of CPO order and map in a public space, should this option be made available at some point.

#### 2.3.2 Disabled people

Results of the Opinions and Lifestyle Survey carried out by ONS showed the social impact of COVID-19 on disabled people in Great Britain. In May 2020, around one in ten disabled people felt very unsafe outside of their home because of the pandemic, compared to around one in 25 for non-disabled people.<sup>32</sup> Disabled people are therefore more likely to feel **vulnerable outside of their home**. As with older people, this may impact the likelihood of disabled people leaving their home to visit copies of CPO documentations, should these become available.

<sup>27</sup> Social Care Institute for Excellence (2020): 'COVID-19 guide for care staff supporting adults with disabilities or autistic adults'. Available at: <a href="https://www.scie.org.uk/care-providers/coronavirus-covid-19/learning-disabilities-autism/care-staff">https://www.scie.org.uk/care-providers/coronavirus-covid-19/learning-disabilities-autism/care-staff</a>

<sup>&</sup>lt;sup>28</sup> Centre for Ageing Better (April 2020) 'COVID-19: How social distancing will deepen inequalities among older people' Available at: <a href="https://www.ageing-better.org.uk/blogs/covid-19-how-social-distancing-will-deepen-inequalities-among-older-people">https://www.ageing-better.org.uk/blogs/covid-19-how-social-distancing-will-deepen-inequalities-among-older-people</a>

<sup>&</sup>lt;sup>29</sup> Disability Action Yorkshire (2020): '6 top tips for accessible social distancing'. Available at: <a href="https://www.disabilityactionyorkshire.org.uk/news/articles/6-top-tips-for-accessible-social-distancing/">https://www.disabilityactionyorkshire.org.uk/news/articles/6-top-tips-for-accessible-social-distancing/</a>

<sup>30</sup> Public Health England (2020): 'Guidance on shielding and protecting people who are clinically extremely vulnerable from COVID-19'. Available at: https://www.gov.uk/government/publications/guidance-on-shielding-and-protecting-extremely-vulnerable-persons-from-covid-19/guidance-on-shielding-and-protecting-extremely-vulnerable-persons-from-covid-19

<sup>31</sup> Age UK (2020): 'Sounding the alarm about the rising risk of malnutrition among older people during lockdown'. Available at: https://www.ageuk.org.uk/latest-press/articles/2020/05/sounding-the-alarm-about-the-rising-risk-of-malnutrition-among-older-people-during-lock-down/

<sup>32</sup> ONS (2020): 'Coronavirus and the social impacts on disabled people in Great Britain: May 2020'. Available at: https://www.ons.gov.uk/peoplepopulationandcommunity/healthandsocialcare/disability/articles/coronavirusandthesocialimpactsondisabledpeopleingreat britain/may2020

#### 2.4 Staff assistance

As per the Government COVID-19 CPO guidance, publication of the order and map online by the acquiring authority sufficiently fulfils the criteria under the Acquisition of Land Act 1981.<sup>33</sup> However, should information solely be made available in an online format, the presence of staff and face-to-face interaction is unlikely to be apparent. Some protected characteristic groups are more likely to disbenefit from the lack of interaction with TSDL scheme staff.

#### 2.4.1 Age: Older people

Older people, in general, value the **interpersonal aspects of communication**, which can often be overlooked in a digitalised world. Oral communication has the added benefit of making the person in question feel valued. The more informal, conversational aspects of information delivery can be preferred by older people, whilst helping them to achieve a sense of community involvement.<sup>34</sup> Although the internet can be a useful tool during public consultation and engagement, it is most beneficial when used as a supplement to face-to-face interaction, not a substitute.<sup>35</sup> The presence of staff to discuss CPO documents is therefore likely to be particularly important to older people.

#### 2.4.2 Disabled people

By law, disabled people have the right to be treated equally and to have **information made accessible** to them, as stated in The Equality Act, 2010. This means that disabled service users must receive information in formats that they are able to understand, and that appropriate support is provided to help them to communicate. Failure to do so may constitute disability discrimination. There is a duty on service providers to make reasonable adjustments to improve accessibility of services for disabled people, such as providing extra staff assistance.<sup>36</sup> Many disabled people prefer face to face and one to one communication, with the ability to ask open questions without distraction or the presence of a large group.<sup>37</sup>

Data published by ONS has demonstrated that in 2018, disabled people were more likely to have been involved in civic participation than non-disabled people (46% compared to 38%, respectively).<sup>38</sup> Service providers should therefore consider these preferences when there is the need to display information to the public to ensure high levels of participation continue.

#### 2.5 Response timeframes

Under the Government COVID-19 CPO guidance, there is potential for acquiring authorities to increase time periods for people to respond when requesting information and when submitting objections to CPO. An increase in CPO response timeframes may benefit disabled people.

<sup>33</sup> Ministry of Housing, Communities & Local Government (2020): 'Coronavirus (COVID-19): compulsory purchase guidance'. Available at: <a href="https://www.gov.uk/guidance/coronavirus-covid-19-compulsory-purchase-guidance">https://www.gov.uk/guidance/coronavirus-covid-19-compulsory-purchase-guidance</a>

<sup>&</sup>lt;sup>34</sup> Age-UK, 'Age Friendly London'. Available at: https://www.ageuk.org.uk/london/projects-campaigns/age-friendly-london/communication-information/

<sup>35</sup> Age UK (no date). 'Engaging with Older People evidence review'. Available at: <a href="https://www.ageuk.org.uk/documents/en-gb/for-professionals/evidence\_review\_engaging\_with\_older\_people.pdf?dtrk=true">https://www.ageuk.org.uk/documents/en-gb/for-professionals/evidence\_review\_engaging\_with\_older\_people.pdf?dtrk=true</a>

<sup>36</sup> Citizen Advice (no date): <a href="https://www.citizensadvice.org.uk/law-and-courts/discrimination/what-are-the-different-types-of-discrimination/duty-to-make-reasonable-adjustments-for-disabled-people/">https://www.citizensadvice.org.uk/law-and-courts/discrimination/what-are-the-different-types-of-discrimination/duty-to-make-reasonable-adjustments-for-disabled-people/</a>

<sup>37</sup> Mencap (no date): Making communication work'. Available at: <a href="https://www.mencap.org.uk/learning-disability-explained/communicating-people-learning-disability-explained/communicating-people-learning-disability">https://www.mencap.org.uk/learning-disability-explained/communicating-people-learning-disability</a>

<sup>38</sup> ONS (2019): 'Disability and social participation, England: 2018'. Available at: https://www.ons.gov.uk/peoplepopulationandcommunity/healthandsocialcare/disability/bulletins/disabilityandsocialparticipationengland/2018

#### 2.5.1 Disabled people

**Autistic people** and people with a **learning disability** might require extra time to interpret complex information, no matter how accessible it is.<sup>39</sup> Evidence from the NHS suggests that people with a learning disability may have a 'significantly reduced ability to understand new or complex information' and are often unable to cope independently.<sup>40</sup> Such individuals will still need support to access easy read documents, while others may need information in a completely different format.<sup>41</sup> As a result, a longer response timeframe may be beneficial to this group to help interpret CPO documents, and ask the Council any questions that may arise.

## 3 Action plan and recommendations

The following seeks to act as a continuation of the action plan presented in the previous TSDL EqIA. The action plan establishes activities and responsibilities to continue ensure equality issues are appropriately mitigated should they arise.

Table 3.1 Action plan

Action	Responsibility	Implementation and timing
Ensure that the CPO documentation is presented to the public in plain English both online and in person (should presenting the information in a public space become a viable option).  Information should be clear, concise and accessible to all, with the option for people to request information in other formats (such as different languages, audio and easy read versions) should this be necessary.	Chichester District Council	All information should be shared in an accessible and transparent manner throughout the entirety of the CPO process. A responsible party should be assigned to the task, ensuring any member of the public who enquires about the format of CPO documentation is responded to in a timely manner.
Consider the use of digital information provision, such as imagery and videos to make CPO documents available online more engaging. These techniques can quickly and simply demonstrate what a scheme will look like upon completion, and be easier to interpret than 2D technical maps and drawings. This action may help to compensate for the lack of staff presence, with staff often helping members of the public interpret scheme drawings and designs.	Countryside Properties Chichester District Council	Prior to CPO documents being made available online, a meeting should be held between Countryside Properties and the Council to discuss the potential benefits of illustrative drawings and imagery to help present material.
Details of staff members that are part of the TSDL project team should be provided alongside the CPO documents made available online. Details should also be provided with documents sent out in the post, should this be requested by a member of public. Telephone numbers and email addresses should be provided so that individuals	Chichester District Council	Prior to CPO documents being made available online, a meeting should be held to discuss which members of the TSDL project team at the Council should be contactable by members of the public with any questions or concerns that may arise.

<sup>39</sup> Change People (no date): 'How to make info accessible guide'. Available at: <a href="https://www.changepeople.org/getmedia/923a6399-c13f-418c-bb29-051413f7e3a3/How-to-make-info-accessible-guide-2016-Fin">https://www.changepeople.org/getmedia/923a6399-c13f-418c-bb29-051413f7e3a3/How-to-make-info-accessible-guide-2016-Fin</a>

<sup>&</sup>lt;sup>40</sup> NHS (2015): 'Supporting people with a learning disability and/or autism who display behaviour that challenges, including those with mental health conditions'. Available at: <a href="https://www.england.nhs.uk/wp-content/uploads/2015/10/service-model-291015.pdf">https://www.england.nhs.uk/wp-content/uploads/2015/10/service-model-291015.pdf</a>

<sup>41</sup> Change People (no date): 'How to make info accessible guide'. Available at: <a href="https://www.changepeople.org/getmedia/923a6399-c13f-418c-bb29-051413f7e3a3/How-to-make-info-accessible-guide-2016-Fin">https://www.changepeople.org/getmedia/923a6399-c13f-418c-bb29-051413f7e3a3/How-to-make-info-accessible-guide-2016-Fin</a>

Action	Responsibility	Implementation and timing
are able to contact staff remotely should they have questions about the scheme or require assistance with interpreting any aspect of the CPO documents. Virtual meetings and conference calls may also be set up using the contact details provided.		
As per Government CPO guidance, the Council should consider increasing time periods for people to respond when requesting information about interests in land to be acquired. A longer time frame also ensures there is adequate time to submit objections to CPO. A longer time frame allows for individuals who are shielding from the virus, and those who are unable to access the internet, to receive documents by post and have a period to interpret the information and raise any questions and concerns with the Council.	Countryside Properties Chichester District Council	Prior to CPO documents being made available online, the Council and Countryside Properties should hold a meeting to discuss appropriate timescales for CPO responses and objections. The impact of COVID-19 on delays to the postal system and peoples' ability to leave the home should be discussed. Consideration should be given to extending the response period by 50% of the original period that fell within lockdown. For example, if one month of the original response period has been impacted by COVID-19, the response timeframe would be extended by two weeks. <sup>42</sup>
Should Government guidelines change meaning copies of the CPO order and map can be displayed in a public space, the necessary social distancing and hygiene measures should be adhered to at all times. This will ensure individuals feel safe when visiting the documents in person, increasing the likelihood of vulnerable groups visiting.	Chichester District Council	The Council should monitor social distancing restrictions throughout the entirety of the CPO process. Should social distancing restrictions be eased sufficiently enough for the inspection of documents to take place in person, this should be adhered to in a timely manner.
Should Government guidelines change meaning copies of the CPO order and map can be easily displayed in a public space, the Council should ensure vulnerable groups (particularly older people and disabled people) are considered. Rest points should be provided if a queue and / or oneway system is implemented, and priority entry should be provided to these groups where queues accumulate.	Chichester District Council	The Council should hold a meeting to discuss the accessibility of the space in which CPO documents are to be inspected, ensuring these are implemented by all members of staff present.

<sup>42</sup> Suggested timeframes have been based on professional judgement. The Government COVID-19 CPO guidance does not provide details on the extent to which CPO response periods should be extended.





**Equality Impact Assessment** 

February 2023

Mott MacDonald 35 Newhall Street Birmingham B3 3PU United Kingdom

T +44 (0)121 234 1500 mottmac.com

Chichester District Council East Pallant House 1 East Pallant Chichester PO19

# Tangmere Strategic Development Location Compulsory Purchase Order (No 2) 2023

**Equality Impact Assessment** 

February 2023

## **Issue and Revision Record**

Revision	Date	Originator	Checker	<b>Approver</b>	Description
A	24 Jan 2020	Cristina Cojocaru Osman Kocini	Hannah Grounds	James Beard	Draft EqIA update
В	5 Feb 2020	Osman Kocini	Hannah Grounds	James Beard	EqIA update following client comments
С	7 Feb 2020	Hannah Grounds	Hannah Grounds	James Beard	Final EqIA update following client comments
D	20 Feb 2023	Hamza Dalvi	Hannah Grounds	James Beard	Updated EqIA following CPO changes
E	22 Feb 2023	Hamza Dalvi	Hannah Grounds	James Beard	EqIA update following client comments
F	28 Feb 2023	Hamza Dalvi	Hannah Grounds	James Beard	EqIA final report

Document reference: 416155 | A | 1

#### Information class: Standard

This document is issued for the party which commissioned it and for specific purposes connected with the above-captioned project only. It should not be relied upon by any other party or used for any other purpose.

We accept no responsibility for the consequences of this document being relied upon by any other party, or being used for any other purpose, or containing any error or omission which is due to an error or omission in data supplied to us by other parties.

This document contains confidential information and proprietary intellectual property. It should not be shown to other parties without consent from us and from the party which commissioned it.

# **Contents**

1	Introduction	1
2	Tangmere Strategic Development Location: redevelopment context	6
3	Area profile	16
4	Impact assessment	22
5	Conclusions and action plan	30
Арр	endices	35
A.	Bibliography	36
B.	Demographic mapping	38
C.	CPO 2 mapping	43

#### 1

## 1 Introduction

#### 1.1 Overview

This report presents the findings of the Equality Impact Assessment (EqIA) for the making of the Chichester District Council (Tangmere) Compulsory Purchase Order (CPO) 2023. In February 2020, Mott MacDonald undertook an EqIA for the making of the 2020 CPO, referred to as CPO 1. However, following minor updates to the scheme boundary, updates to the EqIA are required to reflect CPO 2 (the latest 2023 scheme boundary). The changes have result in an additional area of highways land and privately owned land adjacent to the A27 roundabout being part of the CPO.

The CPO is a key tool in the delivery of housing and other development upon land at Tangmere, referred to within the Chichester District Council's ('the Council') Local Plan as the Tangmere Strategic Development Location (TSDL). This report sets out a summary of the background of the TSDL, the requirements of the Equality Act 2010 ('Equality Act'), and the potential impacts of the TSDL on people with characteristics protected under the Equality Act.

The EqIA presents a comprehensive view of potential effects of the CPO for the TSDL and explores strategies which may help to mitigate any adverse effects of development, using suitable literature. It is intended to analyse the effects of the development to a level proportionate to the associated activities.

The assessment is focussed on the actual and potential impacts (both positive and negative) arising from the development, likely to be experienced by people in light of their protected characteristics. The report sets out the measures put in place by the Council and provides recommendations on how any remaining impacts can be managed or mitigated.

#### 1.2 The Equality Impact Assessment

The EqIA has been undertaken in support of the Council's obligations under UK equality legislation, and in particular the Equality Act. The Act sets out a Public Sector Equality Duty (PSED), at section 149, and is set out in the Figure below.

Figure 1.1: Article 149 of the Equality Act 2010: The Public Sector Equality Duty

- (1) A public authority must, in the exercise of its functions, have due regard to the need to
- (a) eliminate discrimination, harassment, victimisation and any other conduct that is prohibited by or under this Act:
- (b) advance equality of opportunity between persons who share a relevant protected characteristics and persons who do not share it.
- (2) A person who is not a public authority but who exercises public functions must, in the exercise of those functions, have due regard to the matters mentioned in subsection (1).
- (3) Having due regard to the need to advance equality of opportunity between persons who share a relevant protected characteristic and persons who do not share it involves having due regard, in particular, to the need to –
- (a) remove or minimise disadvantages suffered by persons who share a relevant protected characteristic that are connected to that characteristic;
- (b) take steps to meet the needs of persons who share a relevant protected characteristic that are different form the needs of persons who do not share it;
- (c) encourage persons who share a relevant protected characteristic to participate in public life or in any other activity in which participation by such persons is disproportionately low.

Source: Equality Act, 2010

The PSED is intended to support good decision-making – it encourages public bodies such as the Council to understand how different people will be affected by their activities. This helps to ensure policies and services are appropriate and accessible to all and meet different people's needs. The Council must have due regard to the aims of the PSED throughout the decision-making process for the redevelopment of the site. The process used to do this must take account of the protected characteristics which are identified below in the section 1.2.2.

#### 1.2.1 Assessing equality effects

While the PSED does not specify a particular process for considering the likely effects of policies, programmes and projects on different sections of society for public authorities to follow, this process is usually undertaken through some form of equality analysis. This can include EqIA.

By understanding the effect of their activities on different people, and how inclusive delivery can support and open up opportunities, public bodies can be more efficient and effective.

#### 1.2.2 Protected characteristics

This document provides an analysis of the likely or actual effects of policies or proposals on social groups with the following protected characteristics (as defined by the Equality Act):

Protected characteristic	Equality and Human Rights Commission (EHRC) definition		
Age	A person belonging to a particular age (for example 32-year olds) or range of ages (for example 18 to 30-year olds).		
Disability	A person has a disability if they have a physical or mental impairment which has a substantial and long-term adverse effect on that person's ability to carry out normal day-to-day activities.		
Gender reassignment	The process of transitioning from one gender to another.		

Protected characteristic	Equality and Human Rights Commission (EHRC) definition	
Marriage and civil	Marriage is a union between a man and a woman or between a same-sex couple.	
partnership	Couples can also have their relationships legally recognised as 'civil partnerships'. Civil partners must not be treated less favourably than married couples (except where permitted by the Equality Act).	
Pregnancy and maternity after the birth and is linked to maternity leave in the employment context. In the non-work context, protection against maternity discrimination is for 26 weeks after giving birth, and this includes treating a woman unfavourably because she is breastfeeding.		
Race	Refers to the protected characteristic of race. It refers to a group of people defined by their race, colour, and nationality (including citizenship) ethnic or national origins.	
Religion and  Religion has the meaning usually given to it, but belief includes religious and philosophical belief beliefs including lack of belief (such as Atheism). Generally, a belief should affect someone's lift choices or the way they live for it to be included in the definition.		
Sex	A man, woman or non-binary person.	
Sexual orientation	Whether a person's sexual attraction is towards their own sex, the opposite sex or to both sexes.	

The analysis determines the likely or actual effects of policies or proposals on social groups by:

- Assessing whether one or more of these groups could experience disproportionate effects (over and above the effects likely to be experienced by the rest of the population) as a result of the proposal development.
- Identifying opportunities to promote equality more effectively.
- Developing ways in which any disproportionate negative impacts could be removed or mitigated to prevent any unlawful discrimination and minimise inequality of outcomes.

#### 1.3 Approach

#### 1.3.1 Overall approach to the EqIA

The approach to this EqIA employs parts of the bespoke Mott MacDonald INCLUDE toolkit, which sets out the following steps:



#### 1.3.2 Tasks undertaken

Within the steps above, the following tasks were undertaken to deliver the assessment:

#### 1.3.2.1 Understanding the project

Review of redevelopment proposals: A review of the documents associated with the development of Tangmere SDL and the CPO including Chichester Local Plan 2014-2029, the Masterplan and planning background to the scheme, and previous phases of Equalities Assessments undertaken by both the Council and Mott MacDonald.

In terms of consultation, evidence reviewed includes the local Consultation Action Plan, the Council's pre-submission Neighbourhood Plan letter, consultation responses in the Tangmere Neighbourhood Plan, stakeholder feedback on the 'Local Plan Review: Preferred Approach', community feedback from masterplan drop-in sessions and community feedback from public consultation events.

The website of the Council's development partner, Countryside Properties (UK) Ltd ('Countryside'), has also been reviewed to crosscheck the scheme descriptions and the timeline of contractual developments.

#### 1.3.2.2 Evidence, distribution, and proportionality

Desk-based evidence and literature review: In order to better understand the potential impacts arising from the TSDL and CPO, and to help to identify possible mitigations and opportunities associated with the project, relevant published literature from governmental, academic and third sector sources were reviewed. This allowed for the characterisation of potential risks and impacts typically associated with housing developments, to understand whether they apply in this instance.

Demographic analysis of the site and surrounding area: A social and demographic profile of the local area around the TSDL site was collated and compared with wider social and demographic data to understand the context of the area.

#### 1.3.2.3 Impact assessment

Assessment of potential effects: Potential impacts were identified and assessed using the research undertaken in the stages above. Assessment of impacts was undertaken in the light of sensitivity of the affected parties to the TSDL and CPO. Both adverse and beneficial impacts were identified in the context of any mitigation measures implemented or proposed by the Council.

#### 1.3.2.4 Action planning

Making recommendations: Based on the impacts identified, a series of conclusions and further recommendations were developed, to help manage CPO process, the TSDL and the impacts identified in the local area.

#### 1.4 Approach to identifying impacts

#### 1.4.1 Differential impacts

Differential impacts occur where people with protected characteristics are likely to be affected in a different way to other members of the general population. This may be because groups have specific needs or are more susceptible to the impact due to their protected characteristics. These impacts are not dependent on the number of people affected.

The desk-based research stages of the analysis are used to explore the potential impact of the CPO and TSDL. The output of this work identifies those protected characteristic groups that are likely to experience impacts arising from the CPO and TSDL and explains why.

#### 1.4.2 Disproportionate impacts

Disproportionate impacts occur where there is likely to be a comparatively greater effect on people from a particular protected characteristic group than on other members of the general population. Disproportionate effects may occur if the affected community comprises of a higher than average proportion of people with a particular protected characteristic, or because people from a particular protected characteristic group are the primary users of an affected resource.

Identifying disproportionate impacts involves determining the demographic composition of the area where impacts are expected to arise; this work identifies the numbers and proportions of people from protected characteristic groups around North Mundham and Tangmere ward, Chichester and the South East region.

# 2 Tangmere Strategic Development Location: redevelopment context

#### 2.1 Overview

The TSDL is approximately 77ha of land located to the immediate west of the village of Tangmere. The site is greenfield in nature, separated into fields and currently used for agricultural purposes (primarily the growing of crops). There is no physical infrastructure present on the TSDL. The extent of the site is defined by the red line boundary (RLB) as shown in Figure 2.1 below.

Tangmere is a village located to the east of Chichester, within Chichester District Council's administrative boundary, in the South East of England. Several community resources are located in Tangmere, to the east of the TSDL site, including a children's nursery, church, dentist, health centre, primary school and a public hall. The location of these resources is shown in Figure 2.2.

Chichester

Chiche

Figure 2.1: Tangmere Strategic Development Location red line boundary

Source: Mott MacDonald, 2023

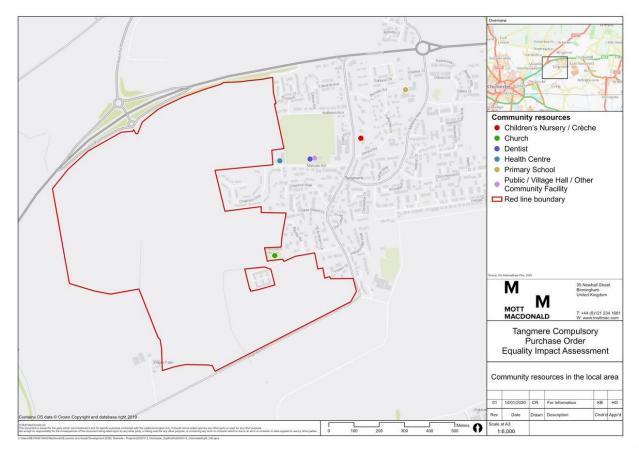


Figure 2.2: Community resources in Tangmere

Source: Mott MacDonald, 2020

The Chichester Local Plan<sup>1</sup>, adopted in 2015, sets out the key policies for the enhancement of the local community through the development of new homes, workspaces and improved transport connection. The key policies that relate to Tangmere are set out below.

- Policy 2 (Development Strategy and Settlement Hierarchy) of the Local Plan identifies
   Tangmere as being capable of accommodating further sustainable growth to enhance and
   develop its role as a settlement hub.
- **Policy 4 (Housing Provision)** states that strategic development locations are allocated in the Local Plan to accommodate 3,250 homes over the local plan period.
- The TSDL is identified within Local Plan Policy 18 for the delivery of 1,000 homes and associated infrastructure including a school, open space and community facilities.
- Policy 7 ('Masterplanning Strategic Development') confirms that development of strategic locations identified in the Local Plan (including the TSDL) will be planned through a comprehensive masterplanning process, which will involve the active participation and input of the relevant stakeholders.

The Local Plan identifies Tangmere as a 'settlement hub' – a local centre that will provide a reasonable range of employment, retail, social and community facilities that serve the

Ochichester District Council (2015) 'Chichester Local Plan: Key Policies 2014-2029'. Available at: <a href="https://www.chichester.gov.uk/CHttpHandler.ashx?id=247598n=0">https://www.chichester.gov.uk/CHttpHandler.ashx?id=247598n=0</a>

community and local catchment areas. The Tangmere Neighbourhood Plan², which was made in 2016, also sets out a future vision for the village and the necessary policies to achieve this. Delivery of the TSDL forms one of the key objectives of both the Chichester Local Plan and Tangmere Neighbourhood Plan, and demonstrates Tangmere's role in improving housing provision and the community enhancement.

The Council's emerging Local Plan proposes to increase the number of dwellings on the TSDL from 1,000 to 1,300. The Chichester Local Plan 2021-2039 was published for the Regulation 19 consultation phase on the 3<sup>rd</sup> February 2023, and will remain open for comment until the 17<sup>th</sup> March 2023. The Council intends to submit the Local Plan to the Secretary of State at a later date in 2023.<sup>3</sup>

In order to facilitate delivery on the site, the Council has decided to bring forward the comprehensive development of the TSDL. Through a competitive tender process, in February 2019 Countryside was appointed as the Council's development partner to help facilitate the residential-led development of the TSDL.

Delivery of the TSDL supports the aspiration of Tangmere Neighbourhood Plan for a 'One Village' concept, using the following components to achieve this:

- A mixed-use 'Village Main Street' (0.5ha) will comprise up to 1,000 sqm of units suited to retail and business use.
- Up to 1,300 dwellings (37.4ha), 30% (390 dwellings) of which will be affordable.<sup>4</sup>
- A two-form entry primary school including early years provision (3ha). The school site will
  also include an additional 0.6ha land to be safeguarded for the potential future expansion to
  three forms of entry.
- Multi-modal access from Tangmere Road at the south of the TSDL and the A27 gradeseparated junction at the north of the TSDL.
- Multi-functional public open space and green infrastructure: including approximately 19.3ha
  of public open space (including amenity and open space), 5ha of formal sports provision,
  and 2.9ha of allotments and a community orchard.
- A network of pedestrian and cycle links, including off-site cycleway improvements.
- Community centre improvements: two options exist at this stage to deliver an expansion of
  the existing community centre in Tangmere, or provide a new centre elsewhere (to be
  determined through planning application process). Facilities in the centre may include
  community rooms, café, indoor sports facilities and library provision.

Figure 2.3 below provides an illustrative masterplan which demonstrates the proposed layout of TSDL.

<sup>&</sup>lt;sup>2</sup> Tangmere Parish Council (2016) 'Tangmere Neighbourhood Plan 2014-2029'. Available at: www.chichester.gov.uk/CHttpHandler.ashx?id=26728&p=0

<sup>&</sup>lt;sup>3</sup> Chichester District Council (2023): 'View and comment on the emerging local plan'. Available at: <u>View and comment on the emerging Local Plan: Chichester District Council</u>

<sup>&</sup>lt;sup>4</sup> 30% affordable housing make up is split 60:40 between affordable rent and intermediate (in line with the Tangmere Neighbourhood Plan) equating to 234 affordable rent homes and 156 intermediate homes. Affordable housing mix will be fixed as part of outline planning application.

All the latest beautiful for the latest beauti

Figure 2.3 TSDL illustrative masterplan

Source: Terence O'Rourke, 2021

#### 2.2 Background to the CPO

Section 226(1)(a) of the Town and Country Planning Act 1990 authorises a local authority to exercise its compulsory purchase powers if it considers that acquiring the land in question will facilitate the carrying out of development, redevelopment, or improvement on, or in relation to, the land being acquired, and it is not certain that they will be able to acquire it by agreement.<sup>5</sup>

- Additionally, a local authority must not exercise the power under section 226(1)(a) of the 1990 Act unless they think that the development, re-development or improvement is likely to contribute to the achievement of any one or more of the following objectives:
- the promotion or improvement of the economic well-being of their area;
- the promotion or improvement of the social well-being of their area;
- the promotion or improvement of the environmental well-being of their area. 6

The Chichester Local Plan (2015) makes provision for the Council to deliver a total of 7,388 homes between 2012 and 2029, with 3,250 dwellings are to be provided at Strategic Development Locations (SDLs). Reflecting on the larger housing development in the Local Plan, delivery of the TSDL is essential in ensuring that there is no shortfall in meeting the regional and wider housing target set out in the Local Plan. The TSDL is the second largest allocation in the Local Plan, accounting for approximately 14% of the housing need for the Local Plan area. The

Ministry of Housing, Communities & Local Government (2019) Guidance on Compulsory purchase process and The Crichel Down Rules

<sup>&</sup>lt;sup>6</sup> Legislation UK (1990) Town and Country Planning Act 1990

Council believes that the TSDL development will benefit the administrative area and the local community in terms of local and regional socio-economic development, and has therefore decided to exercise its CPO powers to facilitate the TSDL development.<sup>7</sup> As a result, those that currently own the greenfield land that comprises the TSDL site have been subject to the Council's CPO powers in CPO 1 (confirmed in November 2021) and may again be subject to a further Order sought through CPO 2.

#### 2.2.1 CPO 1 and CPO 2

The Tangmere Compulsory Purchase Order 2020, referred to as CPO 1, was confirmed on 11 November 2021. However, following the need to include additional land within the Order, there is now a need for a second Order (CPO2) to be made in 2023.CPO 2 incorporates the same land interests as CPO 1 (as amended following the Public Inquiry), but also seeks to acquire further small sections of land located adjacent to the A27 roundabout junction. This land was initially excluded from CPO 1 as it was understood that the land in question was adopted highway, maintained at public expense. However, it was later discovered that records containing this information were incorrect, meaning that this land needed to be included alongside other land interests in CPO 1. The additional area of land required for CPO 2 does not include any new landowners beyond those included in CPO1.

The additional land is comprised of plots 19A, 19B, 19C, 19D, 19E and 19F. Plots 19A, 19B, 19C, 19D and 19F are a section of land approximately 2,390 square metres in area in the ownership of National Highways Company Limited of which Plots 19A, 19C and 19F form part of the adopted highway adjacent to the A27 roundabout and Plots 19B, 19D are non-adopted land, used by National Highways for highway maintenance purposes. Plot 19E is a small section of track which forms part of the larger land registry title of Plot 17, although National Highways Company Limited may hold an ownership interest in this Plot. In addition to this, approximately half of plot 8 from CPO 1 is no longer included in CPO 2. This follows a modification made to CPO1 at the request of Saxon Meadow Tangmere. CPO 2 reflects a smaller 'agreed' area and the plot of land has now been renumbered as plot 9. The appendix contains the most recent CPO 2 map which highlights the above plots of land.

### 2.3 The Council and its development partner's commitments

Following the confirmation of CPO 1, Countryside have maintained regular contact with the landowners and their respective representatives, seeking to negotiate private treaties ahead of CPO 2 in order to acquire interests. As of February 2023, the situation regarding acquisition by agreement is as follows:

- The Council have agreed terms for the voluntary acquisitions of plots 19B, 19C and 19D from National Highways, with the legal agreement for its transfer being negotiated between parties.
- The Council is seeking to agree Heads of Terms with the owners of the Heaver Interests Land for the voluntary acquisition of their interests including Plot 19E.
- The Council is seeking to agree Heads of Terms with the owners of the Pitts Land and the Church Commissioners Land that the voluntary agreements completed in respect of CPO 1 will also apply in respect of CPO 2.
- Countryside and the Council have approached Saxon Meadow Tangmere Limited concerning the CPO to confirm that the modification made to CPO 1 to provide the Saxon

<sup>&</sup>lt;sup>7</sup> Chichester District Council (2015) 'Chichester Local Plan: Key Policies 2014-2029'. Available at: https://www.chichester.gov.uk/CHttpHandler.ashx?id=24759&p=0

Meadow residents with a 'buffer' and retain land adjacent to their main building has also been reflected in CPO 2.

Alongside these private treaty negotiations, the contact and communication made by Countryside with landowners and their representatives includes the following:

- Countryside has kept all of the landowners and their representatives fully updated
  throughout the planning process to date. It has regularly met with the landowners and their
  representatives as part of the ongoing negotiations in relation to land assembly. Meetings
  have been used to inform landowners of any updates to the CPO or wider development
  plans, and to respond to any queries that may arise.
- The landowners have been specifically invited to each of the public consultation events held, with representatives of all principal landowners attending the public exhibition in September 2019.
- Where specific comments have been received from landowners on the TSDL, Countryside
  have sought to address these wherever possible in the same way as all other stakeholders,
  taking account of the detailed technical assessments and overarching need for
  comprehensive redevelopment of the TSDL site.

# 2.4 Stakeholder Engagement

To date, stakeholder engagement has been undertaken for both the preparation of the Chichester Local Plan and Tangmere Neighbourhood Plan, and more recently, the TSDL, specifically in relation to the preparation of the Masterplan and the outline Planning Application (POA) for the site. Engagement for the Local Plan was conducted between 2010 and 2015, whilst the TSDL Masterplan and OPA engagement took place throughout 2019. A summary of both sets of engagement is provided below.

#### 2.4.1 Previous wider Local Plan engagement

Stakeholder engagement took place in line with the planning regulations throughout the preparation of the wider Chichester Local Plan, and the Tangmere Neighbourhood Plan.

The process of allocating the TSDL within the adopted Chichester Local Plan required engagement throughout various stages including consultation on the Preferred Approach plan, Pre-submission consultation, and at Submission stage. During these consultation stages, the Council invited residents, businesses and organisations, including statutory consultees, to make representations on the draft proposed policies, sent out press releases, statutory public notices in newspapers and placed notices in parish magazines. All consultees were notified on their consultation database via email or printed letter, where relevant. Drop-in sessions were also held at locations across Chichester.

Stakeholders from Tangmere were also previously engaged using e-mails as part of the wider consultation process on the Publication version of the Tangmere Neighbourhood Plan between 30 April 2015 and 11 June 2015. Land ownership, communications and the timely inclusion of stakeholder views in the Tangmere Neighbourhood Plan came across as the main issues. Several businesses also highlighted that the masterplan would need to consider a range of opportunities and constraints to the laying out of the infrastructure, services, facilities and housing. An issue was also raised that given that the Neighbourhood Plan for Tangmere included the proposed allocation of small-scale housing and commercial development, it should have noted in advance that this would be subject to the resolution of highway safety and accessibility issues at the planning stage, or as part of the consultation on Community Right to Build Order.

### 2.4.2 TSDL 2019 engagement

Key events that took place as part of the 2019 TSDL engagement for the preparation of the Masterplan and the OPA are as follows:

- October 2018 First introductory meeting with ward member, chair of parish council and chair of parish council environment committee
- April 2019 Meeting with ward member and chair of parish council regarding engagement strategy and programme
- April 2019 Engagement website launched providing details on Countryside's proposed programme of local engagement (<u>www.countryside-tangmere.co.uk</u>). The website includes a 'Latest News' page where regular updates are posted, as well as advertising upcoming engagement events.
- April 2019 Introductory article published in the bi-monthly village newsletter 'Tangmere News'.
- May 2019 The first of a series of three masterplanning workshops was held with representatives of Tangmere Parish Council. The workshop focussed on site opportunities and constraints, and Tangmere's morphology and character, particularly any positive and negative aspects that should be considered as part of the village's future growth.
- June 2019 The second masterplanning workshop was held with representatives of Tangmere Parish Council. The workshop began by considering what makes a 'good place' and the implications of the 'One Village' vision within the Neighbourhood Plan. The workshop also looked at village-wide design objectives and principles that should inform the new development and how these would relate to the overarching vision for Tangmere
- June 2019 Community drop-in events were held over the course of two days in Tangmere Village Centre where members of the project team discussed the evolution of the TSDL Masterplan with the community. There were total of 66 attendees at the three community drop-in sessions. Landowners were informed of the drop-in events in advance via email, with the event advertised in the village via leaflet drop and consultation website.
- June 2019 The third masterplanning workshop was held with representatives of Tangmere Parish Council. The structuring principles of the neighbourhood were considered, mapping the movement network, green infrastructure, drainage, key community facilities and centres, and residential neighbourhoods.
- August 2019 Update article published in Tangmere News.
- August 2019 Countryside wrote to residents of Saxon Meadow to provide an update on the latest masterplanning proposals
- September 2019 Countryside hosted a stand at Tangmere Village Fair where Countryside
  Ltd and the project team spoke to members of the public about the emerging proposals, in
  advance of the public consultation the week.
- September 2019 A public consultation was held between 12 noon and 8pm in 'the Hub' at the Village Centre in Tangmere to update the community on the preparation of the OPA. The landowners were informed of the consultation in advance via email, and the event was advertised in the village via direct mail to householders, the consultation website and in the August 2019 edition of the Tangmere News.
- October 2019 article published in Tangmere News
- December 2019 Article published in Tangmere News. A public Parish Council meeting
  was held at Tangmere Village Centre where the submitted version of the masterplan was
  presented to the parish council and local residents, and questions were answered from those
  present.

#### January 2020 – Article published in Tangmere News.

As part of the 2019 TSDL engagement process summarised above, both landowners and local residents have had opportunities to engage as part of the consultation process – with further engagement with Parish Council and Chichester Cycle Forum, as well as various other statutory consultees.

### 2.4.2.1 Key themes emerging during the 2019 engagement process

The residents of Tangmere and the TSDL landowners are largely in favour of the TSDL Masterplan. However, the landowners expressed the desire to be more involved in the decision-making processes around the design and development of the site. Landowners highlighted that it is vital that the Masterplan is market-tested to give confidence in terms of deliverability. Consequently, further engagement and consultation around the design of TSDL would be welcomed by landowners.

There is a high level of support for the new development and optimism that the TSDL will provide an opportunity to create a mixed, balanced village where young people would like to live and contribute to the community. The new development should provide homes of an appropriate type, size and tenures to address the identified needs, as well as the market demand. Conversely, some stakeholders expressed concerns that the percentage of affordable houses is too high at 30%, but there was no opposition to providing specialised (e.g. accessible or adaptable) housing where it is deemed to be appropriate. Landowners have also suggested that the development should strive to facilitate the delivery of 1,500 dwellings, as opposed to 1,300 currently planned.

A petition opposing new homes behind existing housing on Cheshire Crescent was signed by 50 residents concerned that this could encourage Traveller access and lead to further development on the proposed open space. Stakeholders also raised the concern that construction of new homes in this location could impact on the outlook of the church and amenity of residents in Cheshire Crescent.

Members of the public were supportive of the TSDL creating flexible open spaces that are inclusive for both new and existing residents, including play facilities that are suitable for children of all ages. There was a high level of support for the allotments, particularly in the proposed location, and it was suggested that the schools should have access to a garden area in order to promote outdoor learning. It was requested that consideration be given to providing open space and parks that are suitable for the older population in terms of design. There was also support amongst stakeholders for new gym facilities, as well as a new swimming pool.

Stakeholders suggested that the new school should be delivered as soon as possible to minimise the pressure on the existing school, along with better parking provisions, to prevent the impact on the wider village at drop off and pick up times.

There is also public support for the creation of small workshop spaces alongside retail units, in order to provide a variety of employment opportunities for new and existing residents.

Regarding existing services in Tangmere, such as the GP surgery and pumping station, stakeholders raised concerns that these would not have adequate capacity to cope with additional residents.

Residents supported the creation of new pedestrian and cycle ways, with respondents requesting improved sustainable links into and from the TSDL, along with improved access to surrounding villages and towns. The need for more affordable public transport to and from Tangmere was emphasised.

There is support to keep traffic movements along Malcolm Road to a minimum, in order to maintain the character of the new local centre and ensure the safety of children at the new primary school. Local residents felt that a no-through road would avoid congestion along Malcolm Road and improve road safety for families and children. Concerns around the potential increase in traffic levels and speeds (specifically coming from the A27) and its effect on pedestrian safety, were also raised. Emphasis was placed on children frequently crossing Meadow Way to get to the primary school. As such, it was requested that a new speed limit of 20mph be introduced both in the TSDL and in the existing village.

Concerns for the air quality and noise increase impacts in Tangmere, resultant from the proximity to the A27, and whether this would become worse with more development and vehicles were identified.

#### 2.5 Previous Equalities work

Prior to this EqIA, the Council carried out other forms of equalities analysis. In 2013, the 'Chichester Local Plan EqIA Phase 1', 'Chichester Local Plan EqIA Phase 1 Addendum' and 'Chichester Local Plan EqIA Phase 2' were produced with a focus on the potential equalities impacts of the wider Chichester Local Plan. In addition to the 2013 iterations, the Local Plan Review Preferred Approach EqIA was undertaken in 2018. In 2020, Mott MacDonald carried out both an EqIA (February) and a COVID-19 EqIA addendum (July). An overview of these documents is provided below.

#### 2.5.1 Local Plan Phase 1 EqIA (2013)

Phase 1 of the Local Plan EqIA was produced alongside the Local Plan as a tool to assess the implications of planning policies upon the whole community. The first submission of the Phase 1 EqIA was in January 2013, while the second submission was an Addendum in July 2013. The update to the January 2013 EqIA was necessary because the consultation on the Local Plan Preferred Approach from March to May 2013 resulted in some major amendments to the Local Plan policies. The reports informed public consultation and assessed a list of policies within the Local Plan to prevent discrimination against protected characteristic groups. Both EqIAs concluded that there were no negative impacts of the Local Plan policies on protected characteristic groups. The Local Plan was therefore considered to be inclusive to all people and groups and as such no mitigation measures were necessary.

#### 2.5.2 Local Plan Phase 2 EqIA (2013)

The Phase 2 assessment was submitted alongside the Local Plan. The changes from the Local Plan were not significant in terms of the Protected Characteristics, as the aims of the policies were similar to those in the Preferred Approach. The Phase 2 EqIA also identified that no negative impacts on protected characteristic groups would arise as a result of any of the Local Plan policies. The Local Plan was again considered to be inclusive to all people and groups and therefore no additional mitigation measures were necessary.

# 2.5.3 Local Plan Review Preferred Approach EqIA (2018)

The Council adopted the Chichester Local Plan: Key Policies (2014-2029)<sup>8</sup> in July 2015. However, the Local Plan examination concluded that the Plan did not meet the full housing needs for the area. The Council were therefore required to undertake a Local Plan Review

<sup>&</sup>lt;sup>8</sup> Chichester District Council (2015) 'Chichester Local Plan: Key Policies 2014-2029'

within five years to ensure that the plan area's housing needs were fully met. The Preferred Approach version of the Local Plan set out to achieve this by as identifying strategic locations suitable for development and proposed policies to meet the development needs of the Plan area.

The EqIA published in December 2018 considered the impact of the vision, objectives and policies contained in the Local Plan Preferred Approach. The EqIA indicated that there were no negative impacts on protected characteristic groups as a result of the Preferred Approach. The Local Plan was again considered to be inclusive to all people and protected characteristic groups, with no additional mitigation measures necessary.

### 2.5.4 Tangmere Strategic Development Location EqIA (February 2020)

Mott MacDonald was appointed in February 2020 to author an EqIA based on CPO 1. The EqIA concluded that there were a number of risks, opportunities and potential impacts that could arise for those with protected characteristics, as a result of CPO 1 and the TSDL. The assessment included an Action Plan that set out activities and responsibilities to continue to identify and address equality issues where they arise. Following submission of the 2020 EqIA, the Council secured resolution to make use of compulsory purchase powers to enable the TSDL scheme.

# 2.5.5 Tangmere Strategic Development Location Compulsory Purchase Order: EqIA COVID-19 addendum (July 2020)

Mott MacDonald was appointed in July 2020 to author a COVID-19 addendum to the EqIA that was produced earlier that year. In March 2020, the COVID-19 pandemic resulted in the Council's decision to temporarily suspend work on CPO 1. The Council's primary concern was its inability to satisfy legal requirements to have a set of hard copy scheme documents available for public inspection at the Council offices. In May 2020, in response to the COVID-19 pandemic, the Ministry of Housing, Communities & Local Government (MHCLG) published guidance for acquiring authorities on compulsory purchase matters. The guidance enabled Councils to continue with its CPO powers, providing certain protocols were adhered to. As a result, the Council and its development partner determined that it would be appropriate to recommence work on the TSDL CPO.

The COVID-19 addendum provided a high-level equalities analysis of the government guidance on CPO during the COVID-19 pandemic. The report was designed to assist the Council in appropriately considering the guidance, and continue to implement appropriate measures, so that the CPO process remains as accessible and inclusive to all as is possible.

Ministry of Housing, Communities & Local Government (2020): 'Coronavirus (COVID-19): compulsory purchase guidance'. Available at: https://www.gov.uk/guidance/coronavirus-covid-19-compulsory-purchase-guidance

# 3 Area profile

#### 3.1 Overview

The demographic profile of the area in which the scheme is located is outlined below. It should be noted that the boundary for the ward that the site falls in has changed since 2020, meaning Tangmere falls under the North Mundham and Tangmere ward boundary. This shows the proportion of people with different protected characteristics living in North Mundham and Tangmere (where this data is available) and provides Chichester district, the South East region and England as comparators. Maps of the site based on nationally available data are included in Appendix B.

#### 3.2 Overview

#### 3.2.1 Age

The table below shows the population by age group including children, young people, the working age population and older people. Please note the groups below are not mutually exclusive and the columns are not intended to sum to 100%.

Table 3.1: Population by age group

Age	North Mundham and Tangmere	Chichester	South East	England
Children (aged 0- 15)	20%	16%	19%	19%
Young people (aged 16-24)	9%	9%	10%	11%
Working age population (aged 16-64)	61%	57%	62%	63%
Older people (aged 65 and over)	19%	27%	19%	18%

Source: Census (2021)

The table above shows:

- North Mundham and Tangmere has a significantly higher proportion of children aged 0-15 than Chichester (20% compared to 16%), and a slightly higher proportion than both the South East and England (20% compared to 19%).
- The proportion of young people in North Mundham and Tangmere (aged 16-24) is the same as Chichester (9%), and largely in line with both the South East (10%) and England (11%) averages.
- The working age population (aged 16-64) in North Mundham and Tangmere (61%) is in line with the South East (62%) and England (63%) averages, but is considerably higher than Chichester (57%).

Older people make up 19% of the North Mundham and Tangmere population. This is in line
with both the South East and England averages (19% and 18% respectively), and
considerably lower than Chichester average (27%).

#### 3.2.2 Disability

The table below shows the proportion of the population with a disability that limits their day-to-day activities.

Table 3.2: Population by disability

Disability	North Mundham and Tangmere	Chichester	South East	England
Day-to-Day Activities Limited (either a little or a lot)	16%	17%	16%	17%

Source: Census (2021)

The table above shows that the proportion of the North Mundham and Tangmere population whose day-to-day activities are limited either a little or a lot (16%) is in line with the Chichester (17%), South East (16%) and England (17%) averages.

#### 3.2.3 Gender reassignment

There is no robust data for gender variant people in the study area or the UK more widely. The Government Equalities Office, though, has estimated that the size of the Trans community in the UK could range 200,000 to 500,000.<sup>10</sup>

# 3.2.4 Marriage and civil partnership

No relevant impacts are anticipated with regard to marriage and civil partnership, therefore, demographic data for this groups have not been included in the area profile.

#### 3.2.5 Pregnancy and maternity

The table below shows the number of live births and the Total Fertility Rate (TFR) for Chichester, South East and England. No data is available for North Mundham and Tangmere.

Table 3.3: Population by birth and fertility rates

Births and fertility rate	Chichester	South East	England
Live births	1,032	94,292	595,948
TFR	1.6	1.6	1.55

Source: Office for National Statistics (2021) Live births in England and Wales (data not available at ward level).

The table above shows that the live births and TFR in Chichester are in line with both the South East and England.

<sup>&</sup>lt;sup>10</sup> Government Equalities Office (2018): 'Trans People in the UK'. Available at: https://assets.publishing.service.gov.uk/government/uploads/system/uploads/attachment\_data/file/721642/GEO-LGBT-factsheet.pdf

# 3.2.6 Race and ethnicity

The below table provides a breakdown of the population of Tangmere, Chichester, South East and England by ethnicity.

Table 3.4: Population by race and ethnicity

Race and ethnicity	у	North Mundham and Tangmere	Chichester	South East	England
	White British	86%	90%	74%	79%
	White Irish	0.5%	0.7%	0.9%	0.8%
White	White Gypsy or Irish Traveller	0.5%	0.2%	0.1%	0.2%
	Other White	7%	4%	6%	6%
	White and Black Caribbean	0.4%	0.4%	1%	0.7%
Mixed/multiple ethnic groups	White and Black African	0.3%	0.2%	0.4%	0.4%
	White and Asian	0.6%	0.6%	0.8%	1%
	Other Mixed	0.6%	0.5%	0.8%	0.8%
	Indian	0.6	0.5%	3%	3%
	Pakistani	0.1%	0%	3%	2%
Asian/Asian British	Bangladeshi	0%	0.1%	1%	0.4%
	Chinese	0.5%	0.3%	0.7%	0.8%
	Other Asian	0.7%	0.7%	2%	2%
Black/African/	Black African	0.4%	0.4%	3%	2%
Caribbean/Black	Black Caribbean	0.1%	0.2%	1%	0.5%
British	Other Black	0%	0.1%	0.5%	0.3%
Other ethnic	Arab	0.1%	0.1%	0.6%	0.3%
Other ethnic group	Any other ethnic group	0.7%	0.4%	2%	1%
All BAME groups	BAME	14%	10%	26%	21%

Source: Census (2021)

The above table shows:

- The White British composition of North Mundham and Tangmere (86%) is lower than the Chichester average (90%), but is higher than the South East (74%) and England (79%) averages.
- The proportion of black and minority ethnic (BAME) population in North Mundham and Tangmere (14%) is higher than the proportion in Chichester (10%) but significantly lower than proportions in the South East (26%) and England (21%).

- White Gypsy or Irish Traveller proportion of the population in North Mundham and Tangmere (0.5%) is in line with the Chichester (0.2%), South East (0.1%) and England (0.2%) averages.
- The proportion of Asian/Asian British and Black African, Black Caribbean and Black British population is in line with the Chichester average, but noticeably lower than South East and England averages: Indian (0.6% compared to 3%), Pakistani (0.1% compared to 3% and 12%, respectively), Other Asian (0.7% compared to 2% respectively), Black African (0.4% compared to 3%, and 2%, respectively), Black Caribbean (0.1% compared to 1% and 0.5%, respectively).

#### 3.2.7 Religion and belief

The table below provides a religious profile of North Mundham and Tangmere, compared with Chichester, South East and England.

Table 3.5: Population by religion and belief

Disability	North Mundham and Tangmere	Chichester	South East	England
Christian	49%	53%	47%	46%
Buddhist	0.4%	0.5%	0.6%	0.5%
Hindu	0.3%	0.3%	2%	2%
Jewish	0.2%	0.2%	0.2%	0.5%
Muslim	0.8%	0.6%	3%	7%
Sikh	0%	0%	0.8%	0.9%
Other Religion	0.6%	0.5%	0.6%	0.6%
No Religion	43%	39%	40%	37%
Religion Not Stated	6%	6%	6%	6%

Source: Census (2021)

The table above shows:

- The religious makeup of North Mundham and Tangmere population is largely in line with the Chichester average.
- However, the Christian population in North Mundham and Tangmere (49%) is higher than both the South East (47%) and England (46%) averages.
- The Hindu population living in North Mundham and Tangmere is around a sixth of the size of the England average (0.3% compared to 2%).
- There is a small Muslim population living in North Mundham and Tangmere (0.8%) compared to 7% nationally.
- The proportion of the population in North Mundham and Tangmere that has no religion (43%) is considerably higher than the Chichester (39%), and England (37%) averages, but is in line with the South East average(40%).

# 3.2.8 Sex

The table below shows the proportion of the population who are male and female in North Mundham and Tangmere compared to Chichester, South East and England.

Table 3.6: Population by sex

Births and fertility rate	North Mundham and Tangmere	Chichester	South East	England
Male	48%	48%	49%	49%
Female	52%	52%	51%	51%

Source: Census (2021)

The proportion of men and women in North Mundham and Tangmere is in line with Chichester, South East and national averages.

#### 3.2.9 Sexual orientation

There is no data available on this protected characteristic for the study area. However, emerging experimental statistics relating to sexual identity are available nationally and at a regional level.

In 2016, estimates from the Annual Population Survey (APS)<sup>11</sup> showed that 93% of the UK population identified as heterosexual or straight and 2% of the population identified themselves as lesbian, gay or bisexual (LGB). This comprised of:

- 1.2% identifying as gay or lesbian
- 0.8% identifying as bisexual
- A further 0.5% of the population identified themselves as "Other", which means that they did
  not consider themselves to fit into the heterosexual or straight, bisexual, gay or lesbian
  categories.
- A further 4.1% refused or did not know how to identify themselves.

#### 3.2.10 Socio-economic data

#### Table 3.7: Employment rate of population

The table below shows the proportion of the populations of Chichester, the South East and England who are employed and unemployed.

Employment status	Chichester	South East	England
% Employment rate (% 16-64 year olds)	71%	78%	75%
% Unemployment rate (% 16-64 year olds)	3%	4%	5%

Source: Office for National Statistics (2021) Annual Population Survey. Data not available at ward level.

The table above shows that the employment rate in Chichester (71%) is lower than both the South East (78%) and England (75%) averages. The unemployment rate in Chichester is in line with both the region and national averages.

<sup>11</sup> Source: Office for National Statistics (2017): Available at: https://www.ons.gov.uk/peoplepopulationandcommunity/culturalidentity/sexuality/bulletins/sexualidentityuk/2016

# 3.3 Summary

Table 3.8 below demonstrates where demographic groups in North Mundham and Tangmere are under or over-represented when compared to the regional and national averages, where this data is available.

Table 3.8: Summary of demographic groups

Protected characteristic group		Regional average	National average
Age	Children	Above average	Above average
	Younger people	In line	In line
	Working age	In line	In line
	Older people	In line	In line
Disability	Day-to-Day Activities Limited (either a little or a lot)	In line	In line
Gender reassignment		No data available	No data available
Marriage and civil partne	ership	n/a	n/a
Pregnancy and maternity	Live births	No data available	No data available
y	TFR	No data available	No data available
Race and ethnicity	White	Above average	Above average
	White Gypsy or Irish Traveller	Above average	Above average
	Mixed/multiple ethnic groups	Below average	Below average
	Asian/Asian British	Below average	Below average
	Black/African/Caribbean/Black British	Below average	Below average
	Other ethnic group	Below average	Below average
Religion and belief	Christian	Above average	Above average
	Minority religions	Below average	Below average
	No religion/not stated	In line	In line
Sex	Female	In line	In line
	Male	In line	In line
Sexual orientation		No data available	No data available

Source: Mott MacDonald, 2023

# 4 Impact assessment

#### 4.1 Overview

This section of the report presents the impacts that have been identified in relation to protected characteristic groups. Wherever possible, findings from the wider literature have been included to provide supporting evidence. Impacts that have been identified for the TSDL include those in relation to the construction phase, new housing development, the creation of new community facilities, an improved public realm and loss of income.

Where impacts have not been stated, this is because it is felt that no impact would disproportionately or differentially impact the protected characteristic group.

Table 4.1: Impact assessment

Impacts arising due to CPO				
Impact	Protected characteristic groups affected	Supporting evidence		
Potential loss of income due to loss of land used for agricultural purposes, including the growing of crops.	Older people	Older people tend to have less financial flexibility than the general population and may be disproportionately affected by the financial implications of the CPO due to loss of agricultural land. Research suggests that those who are older when they are made redundant experience additional barriers in returning to employment and achieving financial stability again. 12  As the proposed scheme will lead to a loss of agricultural land, adverse impacts on financial security of older people might arise should they be landowners.		
Impact of redundancy on health and wellbeing due to loss of agricultural land potentially used for business purposes.	Older people	Evidence suggests that the health and wellbeing of older people are particularly vulnerable to impacts associated with involuntary unemployment. This group can be disproportionately negatively impacted by a lower likelihood or re-employment, loss of income and social severance of work-based interactions. <sup>13</sup>		
		Should the redevelopment result in loss of employment currently provided on agricultural land, this may negatively impact older people.		
Impact of increased noise exposure associated with the construction phase of the development.	<ul><li>Children</li><li>Older people</li><li>Disabled</li></ul>	Increased noise exposure has been linked to several negative health outcomes for <b>children</b> , <b>older people</b> and <b>disabled people</b> as they are more vulnerable to the negative healthcare outcomes which occur as a result.		
	people  Religious groups	Noise levels due to increased construction traffic in proximity to schools, or community facilities frequently used by <b>children</b> can negatively impact their concentration and long-term cognitive development. A children's nursery and a primary school are in proximity of TSDL and are likely to be impacted by increased noise		

<sup>12</sup> Leeds University Business School (2004): 'The Economic and Social Impact of Redundancies from Corus and Allied Steel and Wire in Wales'

<sup>&</sup>lt;sup>13</sup> Gallo, W. T., Bradley, E. H., Falba, T. A., Dubin, J. A., Cramer, L. D., Bogardus Jr, S. T., & Kasl, S. V. (2004). Involuntary job loss as a risk factor for subsequent myocardial infarction and stroke: findings from the Health and Retirement Survey'. American journal of industrial medicine, 45(5), 408-416

<sup>14</sup> World Health Organisation (2011): 'Burden of disease from environmental noise Quantification of healthy life years lost in Europe'. Available at http://www.euro.who.int/\_\_data/assets/pdf\_file/0008/136466/e94888.pdf

exposure, and a new school could be created at the early stages of the development.

Health impacts of increased noise exposure on older people include cardiovascular disease, sleep deprivation, stress and anxiety. <sup>15</sup>

Changes to noise levels can impact those with learning disabilities by creating challenging behaviours. Also, noise can discourage disabled people from participating in activities outside the home, leading to social isolation. <sup>16</sup>

There is a church located next to the boundary of the TSDL site. An increase in noise throughout construction has the potential to impact religious ceremonies, should these take place when constructions works are taking place. Religious groups may therefore be impacted from an increased exposure to construction noise.

Should construction of the TSDL lead to a significant increase in noise levels, these groups may be differentially impacted.

Impact of reduced air quality associated with the construction phase of the development.

- Children
- Older people
- Pregnant women
- Disabled people

**Children** can be negatively affected by reduced air quality, as they have faster breathing rates, their lungs are still developing (and thus are more susceptible to changes in air quality) and they are more likely to spend time outdoors <sup>17</sup>, where changes in air quality tend to be greatest.

Older people are more likely to have respiratory or cardiovascular illness when compared to most other age groups, making them more susceptible to the effects of reduced air quality. Those with COPD (Chronic Obstructive Pulmonary Disorder) are particularly at risk.<sup>18</sup> COPD occurs most often in older adults and can also affect people in their middle ages.<sup>19</sup>

Pregnant women living in areas with poor air quality are at risk of giving birth to a baby with a low birthweight, which can lead to an increased risk of the child developing a chronic disease in later life. Research conducted by the Royal College of Physicians indicates that air pollution may negatively impact upon the growth, intelligence and weight of babies in the womb.<sup>20</sup>

Disabled people with heart or lung conditions are particularly vulnerable to serious negative health outcomes linked to reduced air quality.<sup>21</sup>

Should construction of the TSDL lead to a significant increase in air pollution in the local area, these groups may be differentially impacted.

Potential increase in traffic flow during the construction phase and barriers to accessing the community resources.

- Children Older
- peopleDisabled people

Construction of the proposed scheme is likely to increase vehicle movements and congestion around Tangmere and the surrounding area. There is a potential negative impact of increased traffic on **children**, **older people** and **disabled people**. These protected characteristic groups are likely to be regular users of at least one

<sup>15</sup> World Health Organisation (2011): 'Burden of disease from environmental noise Quantification of healthy life years lost in Europe'.

<sup>18</sup> Scope (undated) 'Challenging behaviour', Available at https://www.scope.org.uk/support/parents/challenging-behaviour/reasons

<sup>&</sup>lt;sup>17</sup> Asthma UK, Pollution, available at: https://www.asthma.org.uk/advice/triggers/pollution/

<sup>18</sup> British Heart Foundation (no date): 'Air pollution and cardiovascular disease'. Available at: <a href="https://www.bhf.org.uk/about-us/our-policies/preventing-heart-disease/air-pollution">https://www.bhf.org.uk/about-us/our-policies/preventing-heart-disease/air-pollution</a>

<sup>19</sup> https://www.healthline.com/health/copd/age-of-onset

<sup>&</sup>lt;sup>20</sup> Royal College of Physicans (2016): 'Every breath we take: the lifelong impact of air pollution', available at: https://www.rcplondon.ac.uk/projects/outputs/every-breath-we-take-lifelong-impact-air-pollution

<sup>&</sup>lt;sup>21</sup> Department for Environmental Food and Rural Affairs (2013): 'Guide to UK Air Pollution Information Resources'.

of the community facilities identified to be of close proximity to the TSDL site (please see figure 2.2).

Increased traffic in proximity to schools, or community facilities that are frequently used by **children** can also negatively impact their concentration and long term cognitive development. <sup>22</sup> Stakeholders also expressed their concerns over traffic speeds and the severance impacts affecting the pedestrian safety of children crossing the Meadow Way to get to the primary school.

Research evidence also shows that the presence of vehicular traffic can present a barrier to ability of disabled people<sup>23</sup> and older people<sup>24</sup> in accessing community resources.

# Access to employment opportunities

- Younger people
- BAME groups

Research shows that youth unemployment has consistently been an issue in the UK for around a decade. The unemployment rate for young people aged 16-24 is proportionally higher when compared to other age groups.<sup>25</sup>

Research has found that BAME (Black, Asian and Minority Ethnic) groups are at a disadvantage compared to the White British population, with such inequalities persisting over time. Unemployment rates are particularly high among the African, White Gypsy/Irish Traveller, Pakistani and Bangladeshi ethnic groups.<sup>26</sup>

Temporary employment generated through the need to provide construction and non-construction support throughout the construction period would benefit young people and BAME groups.

#### Impacts arising due to development of the Tangmere Strategic Development Location

#### **Impact Protected** Supporting evidence characteristic groups affected Delivery of 1,300 homes, A study published by Joseph Rowntree Foundation states that in Young 30% of which will be people 2020 competition for the limited supply of social housing will affordable increase. It is predicted that more young people will stay at home BAME for longer, while others will be forced to live in lower-end aroups accommodation as a result of low incomes. Therefore, low-income and vulnerable young people should have improved access to social rented housing.2 BAME households may also be impacted by the availability of affordable housing. In 2017, it was reported that rents were less affordable for most BAME groups when compared to White British households. Two-fifths of people from a BAME background lived in low-income households, and 52% of Black African, Black

<sup>22</sup> World Health Organisation (2011): 'Burden of disease from environmental noise Quantification of healthy life years lost in Europe'. Available at http://www.euro.who.int/ data/assets/pdf file/0008/136466/e94888.pdf

<sup>23</sup> House of Commons Women and Equalities Committee (2017): 'Building for Equality: Disability and the Built Environment'. Available at: https://publications.parliament.uk/pa/cm201617/cmselect/cmwomeq/631/631.pdf

<sup>24</sup> Graham, H et al (2018): 'The experiences of everyday travel for older people in rural areas: A systematic review of UK qualitative studies'. Available at: <a href="https://www.sciencedirect.com/science/article/pii/S2214140518303827">https://www.sciencedirect.com/science/article/pii/S2214140518303827</a>

<sup>25</sup> EY Foundation (2016): 'The employment landscape for young people in the UK'. Available at: https://www.ey.com/Publication/vwLUAssets/Employment landscape for young people in the UK/\$FILE/Employment%20landscape%20for%20young%20people%20in%20the%20UK%20-%20final%20report.pdf

<sup>&</sup>lt;sup>26</sup> Joseph Rowntree Foundation (2015): 'Ethnic Minority Disadvantage in The Labour Market'.

<sup>27</sup> Joseph Rowntree Foundation, 'Housing options and solutions for young people in 2020" (2012) Available at: <a href="https://www.irf.org.uk/report/housing-options-and-solutions-young-people-2020">https://www.irf.org.uk/report/housing-options-and-solutions-young-people-2020</a>

Caribbean, and Black British households lived in Council accommodation compared to 24 per cent of White British.<sup>28</sup>

The above groups are therefore likely to benefit from new, affordable housing as a result of the TSDL. However, in the stakeholder engagement process, there were concerns around the proportion affordable housing proposed (30%) being too high.

Delivery of 1,300 homes which will utilise sustainable design and construction techniques and be more energy efficient.

- Children
- Older people
- groups
- **BAME** Disabled

people

Research shows that well insulated homes are important to children as cold housing can be detrimental to their physical and mental health.25

Older people are particularly vulnerable to the effects of cold housing as they spend 80% of their time in their home, considerably more when compared to the general population. Conditions such as arthritis and rheumatism disproportionately effect older people and are also exacerbated by cold living conditions.31 Research shows that damp, cold and unfit housing can lead to a range of health problems for older people including respiratory conditions, arthritis, heart disease and stroke. Poor housing can also lead to mental health problems caused by stress and anxiety, often exacerbated by worries about high energy bills and fuel poverty.32

In 2016, 17% of BAME households in England were living in fuel poverty compared to 10% of White households (including White ethnic minorities).3

Research has highlighted that over a third of disabled people think that their impairment or condition has an impact on the amount of energy that they consume and pay for. For example, those with reduced mobility may be required to use the heating more to stay warm.<sup>34</sup> Therefore, a more energy efficient house may help to ensure that disabled people have less expensive energy bills. The above groups are therefore likely to benefit from new homes built with sustainable construction techniques and enhanced energy efficiency.

Delivery of 1,300 mixed tenure homes of varied size and type.

- Children
- BAME groups

A 2016 report highlighted that 3.6 million children in England are thought to be affected by poor housing, and a higher proportion of children live in overcrowded conditions than any other age group. Overall, overcrowded conditions present a potential source of stress and can negatively impact a child's emotional and physical health in the long term.35

Research by the Runnymede Trust highlighted that people from all BAME groups are more likely to live in overcrowded housing when compared to the White British population. Around 40% of Black

<sup>&</sup>lt;sup>28</sup> The Poverty Site (2017). See: http://www.poverty.org.uk/06/index.html

<sup>29</sup> Marmot Review Team (2011) 'The Health Impacts of Cold Homes and Fuel Poverty'. London: Department of Epidemiology and Public Health, University College London.

<sup>30</sup> The Housing and Ageing Alliance. (2013). 'Policy Paper: Health, Housing and Ageing'

<sup>31</sup> The Housing and Ageing Alliance. (2013). 'Policy Paper: Health, Housing and Ageing'

<sup>32</sup> Matt Barnes, Carl Cullinane, Sara Scott and Hannah Silvester, People living in bad housing – numbers and health impacts (2013) https://england.shelter.org.uk/\_\_data/assets/pdf\_file/0010/726166/People\_living\_in\_bad\_housing.pdf

<sup>&</sup>lt;sup>33</sup> Department for Business, Energy and Industrial Strategy (2018): 'Fuel Poverty'.

<sup>34</sup> Scope (2018): 'Out in the cold'. Available at: https://www.barrowcadbury.org.uk/wp-content/uploads/2018/03/Out-in-the-cold-Scopereport.pdf

<sup>35</sup> National Children's Bureau (2016): 'Housing and the health of young children: Policy and evidence briefing for the VCSE sector'.

https://www.ncb.org.uk/sites/default/files/field/attachment/Housing%20and%20the%20Health%20of%20Young%20Children.pdf

African and 36% of Bangladeshi people in the UK live in overcrowded housing. 36

The above groups may therefore benefit should the TSDL ensure houses of varied size are built and appropriately allocated upon completion.

Delivery of a two-form entry primary school including early years provision. Children

Education is fundamental to improving health and plays a vital role in social, human and economic development. Education is seen as critical for breaking the poverty cycle, with schools acting as the central focus of many communities.<sup>37</sup> The delivery of a two-form entry primary school will therefore benefit **children** (aged 5-11 years).

Children (aged 3-5 years), particularly those from disadvantaged backgrounds, will also benefit from high quality early years provision at the school. It is the social skills and improved motivation that are gained in this setting that can lead to lower levels of special education and school failure and higher educational achievement in the future.<sup>38</sup>

Children, particularly those from disadvantaged backgrounds, are therefore likely to benefit from the new two-form entry primary school, which includes early years provision.

Delivery of public open space including 2.1ha of allotments and 0.8ha for a community orchard.

- Disabled people
- Pregnant women
- Older people

Research into the health benefits of green space has found that it can positively impact both physical and mental health, highlighting the potential impact of increased green space for those who are disabled. Access to safe green and open space can benefit people with mental health illnesses as evidence suggests that this can significantly improve people's mental health and wellbeing. Spending time in green and open space can reduce stress, restore thoughts and attention, initiate reflection, reduce mental fatigue and improve cognition.<sup>39</sup>

Evidence suggests that **pregnant women**'s exposure to green space can improve children's development in the womb. <sup>40</sup> Access to safe green and open space can also benefit pregnant women by reducing blood pressure and depression. <sup>41</sup>

Research shows that gardening can have a positive impact on older people, suggesting that an allotment would be beneficial to this group. According to research, gardening can be beneficial to an older person's mental health, sense of responsibility, connection to others and continuation of learning. Gardening, especially in a community environment, can also alleviate feelings

Runnymede Trust (2016) 'Ethnic Inequalities in London: Capital For All'. Available at: https://www.runnymedetrust.org/uploads/images/London%20Inequality%20report%20v3.pdf

<sup>37</sup> Global Partnership for Education (no date): 'Benefits of Education'. Available at: <a href="https://www.globalpartnership.org/benefits-of-education">https://www.globalpartnership.org/benefits-of-education</a>

<sup>38</sup> Edward C. Melhuish, Institute for the Study of Children, Families & Social Issues, Birkbeck, University of London, 'A literature review of the impact of early years provision on young children, with emphasis given to children from disadvantaged backgrounds'

<sup>&</sup>lt;sup>39</sup> Hartig, T. Mang, M. Evans, G.W (1991) Restorative effects of natural environment experiences; Hartig, T. Mitchell, R. DE VRIES, S. and Frumkin, H. (2014) Nature and health; Herzog, T. Black, A.M. Fountaine, K.A. Knotts, D.J (1997) Reflective and attentional recovery as distinctive benefits of restorative environments; Kaplan, R and Kaplan, S (1989) The experience of nature: A psychological perspective; Ulrich, R.S., Simmons R.F., Losito B.D., Fiority, E, Miles, M.A and Zeison, M. (1991) Stress recovery during exposure to natural and urban environments.

<sup>&</sup>lt;sup>40</sup> Dadvand, P. Wright, J. Martinez, D. Basagana, X. McEachan, R.R.C. Cirach, M. Gidlow, C.J. De Hoogh, K. Grazuleviciene, R. and Nieuwenhuijsen, M.J. (2014) Inequality, green spaces, and pregnant women: roles of ethnicity and individual and neighbourhood socioeconomic status.

<sup>41</sup> Grazuleviciene, R. Dedele, A. Danileviciute, A. Venclovine, J. Grazulevicius, T. Andrusaityte, S. Uzdanaviticute, I and Nieuwenhuijsen, M.J. (2014) The Influence of Proximity to City Parks on Blood Pressure in Early Pregnancy; McEachan, R.R. Prady, S.L. Smith, G. Fairley, L. Cabieses, B. Gidlow, C. Wright, J Dadvand, P. Van Gent, D and Nieuwenhuijsen, M.J. (2016) The association between green space and depressive symptoms in pregnant women: moderating roles of socioeconomic status and physical activity.

of loneliness in this group. <sup>42</sup> Stakeholders have identified the need for accessible open spaces and parks designed for older people.

The above groups are therefore likely to benefit from the public open space, including the 2.1ha allotments and 0.8ha of community orchard.

Delivery of 1.9ha formal sports provision (sport pitches, sports pavilion, children's play area)

- Children
- Younger people
- Older people
- BAME groups
- Disabled people

**Children** are particularly likely to benefit from increased formal sports provision, including a designated children's play area. Research suggests that, in early childhood, children gain vital social, conceptual and creative skills through outdoor free play. 43

Increased recreational space, including access to formal sport provisions, can provide numerous health benefits for younger people. Such benefits include reduced body fat and the promotion of healthy weight, enhanced bone and cardio-metabolic health and enhanced psychological wellbeing. 44 The need for new gym facilities was also emphasised throughout the engagement process, where stakeholders additionally requested a swimming pool to be included as part of the planning proposals in Tangmere.

With regards to an active environment, physical activity is proven to be beneficial to the health of older people. People over the age of 65 who spend an average of 10 hours or more a day sedentary have higher rates of falls, obesity, heart disease and premature death compared to the general population. Similarly, older people who are physically active have lower rates of all-cause mortality, type 2 diabetes, high blood pressure and stroke. Evidence also suggests that the health of older people increases where there is more space for walking close to home, such as green spaces.

Evidence shows that individuals from BAME backgrounds are twice as likely as White British people to use parks and green spaces to meet and socialise with friends and participate in sporting activity.<sup>48</sup>

Research by Public Health England suggests that **disabled people** are half as likely as non-disabled people to be physically active. For example, only one in four people with learning difficulties take part in physical activity each month compared to over half of those without a disability. 49

The above groups are therefore likely to benefit from the 1.9ha of formal sports provision (sport pitches, sports pavilion, children's play area).

<sup>42</sup> The King's Fund (2016): 'Gardens and health: Implications for policy and practice'. Available at: https://www.kingsfund.org.uk/sites/default/files/field/field\_publication\_file/Gardens\_and\_health.pdf

<sup>43</sup> Nation Children's Bureau (2007): 'Free Play in Early Childhood'

<sup>44</sup> Nina Morris, 'OPENspace: the research centre for inclusive access to outdoor environments', 2003 Available at: http://www.openspace.eca.ed.ac.uk/wp-content/uploads/2015/10/Health-Well-being-and-Open-Space-literature-review.pdf and 'Access to green and open spaces and the role of leisure services' <a href="https://www.kingsfund.org.uk/projects/improving-publics-health/access-green-and-open-spaces-and-role-leisure-services">https://www.kingsfund.org.uk/projects/improving-publics-health/access-green-and-open-spaces-and-role-leisure-services</a>

<sup>&</sup>lt;sup>45</sup> NHS (2018): 'Exercise as you get older'. Available at: <a href="https://www.nhs.uk/live-well/exercise/exercise-as-you-get-older/">https://www.nhs.uk/live-well/exercise/exercise-as-you-get-older/</a>

<sup>46</sup> World Health Organization (no date): 'Physical activity in older adults'. Available at: http://www.who.int/dietphysicalactivity/factsheet\_olderadults/en/ http://www.who.int/dietphysicalactivity/factsheet\_olderadults/en/

<sup>&</sup>lt;sup>47</sup> Public Health England (2014): 'Everybody active, every day'. Available at: https://assets.publishing.service.gov.uk/government/uploads/system/uploads/attachment\_data/file/374914/Framewo\_rk\_13.pdf

<sup>&</sup>lt;sup>48</sup> Fields in Trust. (2018); Revaluing Parks and Green Spaces: 'Measuring their economic and wellbeing value to individuals'

<sup>&</sup>lt;sup>49</sup> Public Health England (2016) Health matters: getting every adult active every day.

Creation of a network of pedestrian and cycle links

- Children
  - Younger people
- Working age people
- Disabled people
- BAME groups

Children who cannot move about safely and independently on foot and bicycle often become more dependent on their parents for mobility needs, and less physically active themselves. This, in turn, reduces opportunities for children to develop certain cognitive, motor and physical skills – as well as contributing towards childhood obesity risks.<sup>50</sup>

Currently, 41% trips made to school by children between the ages of five and ten are made by car. If walking, cycling and scooting to school was promoted, this would have an impact on air pollution, especially around school gates when currently parents are dropping off / picking up children.<sup>51</sup>

Promotion of active travel over private car use would have a large impact on younger people and working age people due to the likelihood of the modal switch, especially on a commute to work. A study examining individual, employment and psychosocial factors influencing walking to work found walkers were younger (and generally under 30), did not have a car or free car parking at work, were more confident about including walking in their commute, and had support from colleagues. <sup>52</sup> Also, adults who commute to work by active and public modes of transport have been shown to have significantly lower body mass index (BMI) and percentage body fat than their counterparts using private cars. <sup>53</sup>

Cycling infrastructure often does not cater for the needs of disabled people. This is largely due to cycling infrastructure not being inclusive or adopted to specific needs. It is therefore important that the needs of disabled cyclists are considered in infrastructure design.<sup>54</sup> Regular physical activity can also improve mental health amongst those with serious mental illness.<sup>55</sup>

According to a 2011 research report published by TfL, BAME groups are currently under-represented in cycling. <sup>56</sup> It is therefore important that this group are considered in the promotion of active travel.

The above groups are therefore likely to benefit from a network of pedestrian and cycle links.

Delivery of a 'Village Main Street' with units for retail and business use

- Young people
- BAME groups

Research shows that youth unemployment has consistently been an issue in the UK for around a decade. The unemployment rate for young people aged 16-24 is proportionally higher when compared to other age groups.<sup>57</sup>

Research has found that BAME groups are at a disadvantage compared to the White British population, with such inequalities persisting over time. Unemployment rates are particularly high

<sup>&</sup>lt;sup>50</sup> WHO, Health co-benefits of climate change mitigation -Transport sector, 2011

<sup>&</sup>lt;sup>51</sup> Health matters : air pollution <a href="https://www.gov.uk/government/publications/health-matters-air-pollution/health-matters-

<sup>52</sup> Verplanken B, Walker I, Davis A, Jurasek M. 'Context change and travel mode choice: combining the habit discontinuity and self-activation hypotheses.' (2008)

Flint E, Cummins S, Sacker A. 'Associations between active commuting, body fat, and body mass index: population based, cross sectional study in the United Kingdom.' Available at: <a href="https://www.bmj.com/content/349/bmj.g4887">https://www.bmj.com/content/349/bmj.g4887</a>

<sup>&</sup>lt;sup>54</sup> We are Cycling UK (2017): 'What is inclusive cycling?'. Available at: https://www.cyclinguk.org/blog/what-inclusive-cycling

<sup>55</sup> Richardson, C., Faulkner, G., McDevitt, J., Skrinar, G., Hutchinson, D., Piette, J. (2005) Integrating physical activity into mental health services for persons with serious mental illness.

<sup>56</sup> Transport for London (2011): 'What are the barriers to cycling amongst ethnic minority groups and people from deprived backgrounds?'. Available at: <a href="http://content.tfl.gov.uk/barriers-to-cycling-for-ethnic-minorities-and-deprived-groups-summary.pdl">http://content.tfl.gov.uk/barriers-to-cycling-for-ethnic-minorities-and-deprived-groups-summary.pdl</a>

For EY Foundation (2016): 'The employment landscape for young people in the UK'. Available at: https://www.ey.com/Publication/vwLUAssets/Employment\_landscape\_for\_young\_people\_in\_the\_UK/\$FILE/Employment%20landscape%20for%20young%20people%20in%20the%20UK%20-%20final%20report.pdf

#### Impacts arising due to CPO among the African, White Gypsy/Irish Traveller, Pakistani and Bangladeshi ethnic groups. An increase in employment opportunities as a result of new business and retail units located on the TSDL is therefore likely to positively impact younger people and BAME groups. Delivery of a new A community centre provides a public location in which members Older of a specific community can come together as a group to enjoy community centre people group activities, social support and public information that can Disabled change in response to local community needs. 59 Community people centres are likely to benefit groups that are more likely to experience loneliness, by providing a means for social interaction and engagement. According to Age UK, there are currently 1.4m lonely older people living in England. Loneliness occurs when people's ability to have meaningful conversations and interactions is inhibited. Community participation and involvement is one way of supporting those experiencing loneliness.60 A 2017 survey conducted by disability charity Scope found that 67% of disabled people felt lonely in the past year, and on a typical day one in eight disabled people had less than half an hour's interaction with someone else. 61 Further research shows that those with physical and mental health conditions can be more likely to be isolated because of their condition, which can ultimately increase feelings of loneliness amongst this group. 62 The importance of community activities was also identified as part of the stakeholder engagement process, where stakeholders put an emphasis on increased retail activity, facilities and new village centre. The creation of a new community centre may therefore benefit the above groups by providing a local space for social interaction and engagement.

<sup>58</sup> Joseph Rowntree Foundation (2015): 'Ethnic Minority Disadvantage in The Labour Market'.

<sup>59</sup> My Community (2017): 'Community hubs for local services'. Available at: <a href="https://mycommunity.org.uk/help-centre/resources/local-services/community-hubs/">https://mycommunity.org.uk/help-centre/resources/local-services/community-hubs/</a>

<sup>&</sup>lt;sup>60</sup> Age UK (2018): 'All the Lonely People'. Available at: <a href="https://www.ageuk.org.uk/globalassets/age-uk/documents/reports-and-publications/reports-and-briefings/loneliness/loneliness-report final 2409.pdf">https://www.ageuk.org.uk/globalassets/age-uk/documents/reports-and-publications/reports-and-briefings/loneliness/loneliness-report final 2409.pdf</a>

<sup>61</sup> Scope (2017): 'Nearly half of disabled people chronically lonely'. Available at: <a href="https://www.scope.org.uk/press-releases/nearly-half-of-disabled-people-chronically-lonely">https://www.scope.org.uk/press-releases/nearly-half-of-disabled-people-chronically-lonely</a>

<sup>62</sup> Merton Council (2018): 'The Merton Story – health and wellbeing in Merton in 2018'. Available at: https://www2.merton.gov.uk/Merton%20Story%20FINAL\_.lune\_2018.pdf

# 5 Conclusions and action plan

#### 5.1 Conclusion

The EqIA has identified a number of risks, opportunities and potential impacts that could arise for those with protected characteristics, as a result of CPO 2 and the development of the TSDL. The table below summarises the potential impacts on the different groups of the residents and the proposed mitigation and enhancement measures. Further recommendations have also been provided where appropriate.

Table 5.1: Summary of potential impacts, mitigations and recommendations

Potential impact	Protected characteristic groups affected	Mitigation / enhancement measures in place	Recommendations
Loss of agricultural land currently used for business purposes	Older people	Financial compensation for landowners via private treaty negotiations  Ongoing engagement and meetings with landowners throughout the development and planning process	Produce a user-friendly guide to compensation for landowners that states their rights, how much compensation they are entitled to and steps that they have to take throughout the CPO process.  Have regular conversations with the landowners in order to share timescales and details of the redevelopment, considering their feedback and concerns they may have around loss of income or employment opportunities.
Impact of increased noise exposure and reduced air quality	<ul> <li>Children</li> <li>Older people</li> <li>Pregnant women</li> <li>Disabled people</li> </ul>	Considerate design of the site layout with sufficient landscape buffers in order to reduce exposure of future occupants and users of the site to poor air quality and noise. 63	Effective management of noise impacts can be achieved through a range of measures including restrictions on appropriate working hours.  Reduced noise pollution can also be achieved through careful handling of materials; utilisation of low impact technologies; and effective use of sound shields.
			During the construction period, measures should be implemented to limit the negative impacts of reduced air quality. This could include the development and adoption of a Construction Environmental Management Plan (CEMP), incorporating provisions to screen sites to stop dust spreading and limiting the number of vehicles needed on site at any one time.
Improved housing provision	<ul><li>Children</li><li>Older people</li><li>Disabled people</li></ul>	The TSDL will provide 1,300 new homes, 30% of which are to be affordable housing.	Strive to ensure the provision of an appropriate proportion of accessible homes is considered to benefit those with a mobility impairment or who use a wheelchair. Consider implementing a target of 10% accessible homes <sup>64</sup> as part of the TSDL

<sup>&</sup>lt;sup>63</sup> Countryside, 'Tangmere Strategic Development Location – Masterplan Document' (2019). Available at: <a href="https://www.countryside-tangmere.co.uk/downloads/masterplan-document.pdf">https://www.countryside-tangmere.co.uk/downloads/masterplan-document.pdf</a>

<sup>&</sup>lt;sup>64</sup> Accessible homes would be required to meet Building Regulation requirement M4 (3) 'wheelchair user dwellings', i.e. a home is designed to be wheelchair accessible, or easily adaptable for residents who are wheelchair users.

Potential impact	Protected characteristic groups affected	Mitigation / enhancement measures in place	Recommendations
	People from BAME	Sustainable design and construction techniques	through Reserved Matters, where this is attainable.
	backgrounds	will be used to ensure homes are energy efficient.	Ensure the provision of an appropriate mix of housing (property size, number of bedrooms, housing tenure) that addresses the range of local housing needs.
			Keep local residents informed of new housing provision, should they wish to relocate once the TSDL is complete.
Employment opportunities	<ul> <li>Young people</li> <li>People from BAME backgrounds</li> </ul>	As a direct and indirect result of the development, new jobs will be created for those living in Tangmere and neighbourhood areas.	Develop a range of suitable proposals that maximise the employment, apprenticeship and training opportunities created by the development, for local residents, both at the construction stage and after the development is finished.
			Strive to include contract clauses that specify a certain proportion of the construction workforce is drawn from the local area and offer opportunities for workbased training, such as apprenticeships.
			Consider discussing the potential to add small workshop spaces alongside retail units, in order to provide a variety of employment opportunities for new and existing residents. This should be discussed between the Council and Countryside Properties.
Access to open public space and green space	<ul><li>Older people</li><li>Disabled people</li></ul>	An increase in the quantity of green space including 2.1ha allotments, 0.8ha for a community orchard and formal sports provision.	Ensure that improvements to public space and green space appropriately consider best practice in accessible design, that would benefit older and disabled people, including those with mobility and sensory impairments.
			Consider involving local schools in the running of allotments to encourage outdoor learning.
Access to a better active travel network	<ul><li>Children</li><li>Younger people</li><li>Working age people</li></ul>	and cycle links, including off-site cycleway improvements, will be developed as part of the	Ensure that improvements to active travel infrastructure appropriately consider best practice in accessible design, that would benefit disabled people, including those with mobility and sensory impairments.
	<ul> <li>Disabled TSDL.</li> <li>people</li> <li>People who are deprived</li> <li>BAME groups</li> </ul>	TODE.	Where cyclists and pedestrians have to share the road with traffic, it is essential that traffic is slowed down. However, traffic-free and segregated cycle paths and footpaths would be safer.
			Make cycling more economically accessible through initiatives such as recycled/pool bikes, empowering members of the local community to help plan and deliver such initiatives.
			Ensure that plans (as per the Transport Assessment and Outline Planning

Potential impact	Protected characteristic groups affected	Mitigation / enhancement measures in place	Recommendations
			Application) for TSDL to be better integrated with the local public transport network are realised in order to encourage sustainable transport use.
			Consider introducing a new 20mph speed limit both in the existing village and the new TSDL.
Access to social infrastructure and community resources	<ul><li>Older people</li><li>Disabled people</li></ul>	The TSDL will provide a new community centre.	Ensure that the community centre provides adequate space for community-based activities, with consideration given to provision of events for older and disabled people.

Source: Mott MacDonald, 2020

# 5.2 Action Plan

The following action plan seeks to establish activities and responsibilities to continue to identify and address equality issues where they arise.

Table 5.2: Action Plan

Action	Responsibility	Implementation and timing
Ensure continued engagement with landowners and all those who have a land interest in the TSDL about the CPO Process and planning permission, including;  A review and update of information available on the dedicated website  Additional development update and	Chichester District Council Countryside Properties	Information sessions and meetings to be continued to be scheduled with landowners and/or their appointed representatives.  All information should be shared in a transparent manner.  Any new equality issues that arise as a result of the engagement that
engagement meetings.		are not identified in this document should be flagged.
Consideration should be given to ensuring all information is provided in appropriate formats and languages to suit different needs where required.		Each task should be assigned to a responsible party.
Ensure continued engagement with the local community and residents including;	Countryside Properties to coordinate in consultation with Chichester District Council	Programme of future engagement events to be kept under review by Countryside in consultation with
<ul> <li>Additional development update and engagement meetings</li> </ul>		Chichester District Council, and the consultation website to be kept
<ul> <li>Development update and consultation events</li> </ul>		updated accordingly as the CPO, planning and development process progresses.
Information sessions on specific topics affecting local community		All information should be shared in a transparent manner.
stakeholders  Consideration should be given to ensuring all information is provided in appropriate formats and languages to suit different needs.		Any new equality issues that arise as a result of the engagement that are not identified in this document are flagged.
Suit uniterent needs.		
Create a strategy that highlights the responsible parties' commitment to	Countryside Properties Chichester District Council	Responsible parties should strive to develop a range of suitable

Action	Responsibility	Implementation and timing
supporting employment in the local area as a result of the redevelopment.		proposals that maximise the employment, apprenticeship and training opportunities created by the development, for local residents and from neighbourhood area. This may include introducing contract clauses that specify a certain proportion of the construction workforce is drawn from the local area.
Create a strategy to manage effectively the noise and air pollution impacts during the construction works.	Countryside Properties Chichester District Council	Before and during the construction period, measures should be implemented to limit the negative impacts of noise and reduced air quality.  This will include the development and adoption of a CEMP (as determined in the Environmental Statement), which should be made publicly available and accessible to all. It has already been determined that a monitoring programme of noise and vibration levels shall be detailed as part of the CEMP.  A responsible party is to be assigned.
Engage with local residents and keep them informed of new housing provision, should they wish to relocate once the TSDL is complete.	Countryside Properties Chichester District Council	Regular sessions of engagement with local residents should take place at different stages of the development.  A responsible party should be assigned.
Produce a strategy to make active travel a priority and promote it as a positive option, creating a safe and accessible to all network.	Chichester District Council	The Local Planning authority should continue to devise and implement such policies that maximise the potential of active and sustainable travel, with consideration given to public transport incorporated in the scheme. These can and should be properly considered at any future reserved matters applications stage.
Ensure that the community centre provides adequate space for community-based activities, with consideration given to provision of events for older and disabled people.	Countryside Properties Chichester District Council	The responsible parties should decide as soon as possible the provision of a new or an enhanced community centre and its design in consultation with Tangmere Parish Council. Plans submitted currently allow for both options and these can be settled as part of any future reserved matters application. However, the more general provision will be secured within the section 106 legal agreement relating to this application.

# **Appendices**

A.	Bibliography	36
B.	Demographic mapping	38

# A. Bibliography

- 1. Age UK (2018): 'All the Lonely People'
- 2. Asthma UK (2019) Pollution
- 3. British Heart Foundation (no date): 'Air pollution and cardiovascular disease'
- 4. Chichester District Council (2015) 'Chichester Local Plan: Key Policies 2014-2029'
- 5. Chichester District Council (2015) 'Chichester Local Plan: Key Policies 2014-2029 (page 40, 49, 60 and 114 for each policy)
- 6. Chichester District Concil (2019): 'Tangmere Strategic Development Location Draft EqIA'
- 7. Countryside (2019) 'Tangmere Strategic Development Location Masterplan Document'
- 8. Dadvand, P. Wright, J. Martinez, D. Basagana, X. McEachan, R.R.C. Cirach, M. Gidlow, C.J. De Hoogh, K. Grazuleviciene, R. and Nieuwenhuijsen, M.J. (2014) Inequality, green spaces, and pregnant women: roles of ethnicity and individual and neighbourhood socioeconomic status.
- 9. Department for Business, Energy and Industrial Strategy (2018): 'Fuel Poverty'.
- 10. Department for Environmental Food and Rural Affairs (2013): 'Guide to UK Air Pollution Information Resources'.
- 11. Edward C. Melhuish, Institute for the Study of Children, Families & Social Issues, Birkbeck, University of London, 'A literature review of the impact of early years provision on young children, with emphasis given to children from disadvantaged backgrounds'
- 12. EY Foundation (2016): 'The employment landscape for young people in the UK'.
- 13. Fields in Trust. (2018); Revaluing Parks and Green Spaces: 'Measuring their economic and wellbeing value to individuals'
- 14. Flint E, Cummins S, Sacker A. 'Associations between active commuting, body fat, and body mass index: population based, cross sectional study in the United Kingdom.'
- Gallo, W. T., Bradley, E. H., Falba, T. A., Dubin, J. A., Cramer, L. D., Bogardus Jr, S. T., & Kasl, S. V. (2004). Involuntary job loss as a risk factor for subsequent myocardial infarction and stroke: findings from the Health and Retirement Survey. American journal of industrial medicine, 45(5), 408-416
- 16. Global Partnership for Education (no date): 'Benefits of Education'.
- 17. Government Equalities Office (2018): 'Trans People in the UK'.
- 18. Graham, H et al (2018): 'The experiences of everyday travel for older people in rural areas: A systematic review of UK qualitative studies'.
- 19. McEachan, R.R. Prady, S.L. Smith, G. Fairley, L. Cabieses, B. Gidlow, C. Wright, J Dadvand, P. Van Gent, D and Nieuwenhuijsen, M.J. (2016) The association between green space and depressive symptoms in pregnant women: moderating roles of socioeconomic status and physical activity.
- 20. Hartig, T. Mang, M. Evans, G.W (1991) 'Restorative effects of natural environment experiences'
- 21. House of Commons Women and Equalities Committee (2017): 'Building for Equality: Disability and the Built Environment'. Available at: https://publications.parliament.uk/pa/cm201617/cmselect/cmwomeq/631/631.pdf
- 22. Joseph Rowntree Foundation (2015): 'Ethnic Minority Disadvantage in The Labour Market'.
- 23. Joseph Rowntree Foundation, 'Housing options and solutions for young people in 2020" (2012)
- 24. Leeds University Business School (2004): 'The Economic and Social Impact of Redundancies from Corus and Allied Steel and Wire in Wales'
- 25. Legislation UK (1990) Town and Country Planning Act 1990

- 26. Marmot Review Team (2011) 'The Health Impacts of Cold Homes and Fuel Poverty'. London: Department of Epidemiology and Public Health, University College London.
- 27. Matt Barnes, Carl Cullinane, Sara Scott and Hannah Silvester, People living in bad housing numbers and health impacts (2013)
- 28. Merton Council (2018): 'The Merton Story health and wellbeing in Merton in 2018'.
- 29. Ministry of Housing, Communities & Local Government (2019) Guidance on Compulsory purchase process and The Crichel Down Rules
- 30. My Community (2017): 'Community hubs for local services'.
- 31. Nation Children's Bureau (2007): 'Free Play in Early Childhood'
- 32. National Children's Bureau (2016): 'Housing and the health of young children: Policy and evidence briefing for the VCSE sector'.
- 33. Public Health England (2016) Health matters: getting every adult active every day.
- 34. Richardson, C., Faulkner, G., McDevitt, J., Skrinar, G., Hutchinson, D., Piette, J. (2005) Integrating physical activity into mental health services for persons with serious mental illness.
- 35. Royal College of Physicans (2016): 'Every breath we take: the lifelong impact of air pollution'
- 36. Runnymede Trust (2016) 'Ethnic Inequalities in London: Capital For All'.
- 37. Scope (2017): 'Nearly half of disabled people chronically lonely'.
- 38. Scope (2018): 'Out in the cold'.
- 39. Scope (undated) 'Challenging behaviour'
- 40. Source: Office for National Statistics (2017)
- 41. Tangmere Parish Council (2016) 'Tangmere Neighbourhood Plan 2014-2029'.
- 42. The Housing and Ageing Alliance. (2013). 'Policy Paper: Health, Housing and Ageing'
- 43. The Poverty Site (2017).
- 44. Transport for London (2011): 'What are the barriers to cycling amongst ethnic minority groups and people from deprived backgrounds?'.
- 45. Verplanken B, Walker I, Davis A, Jurasek M. (2008) 'Context change and travel mode choice: combining the habit discontinuity and self-activation hypotheses.'
- 46. We are Cycling UK (2017): 'What is inclusive cycling?'
- 47. WHO (2017) Health co-benefits of climate change mitigation -Transport sector
- 48. World Health Organisation (2011): 'Burden of disease from environmental noise Quantification of healthy life years lost in Europe'.

# **B.** Demographic mapping

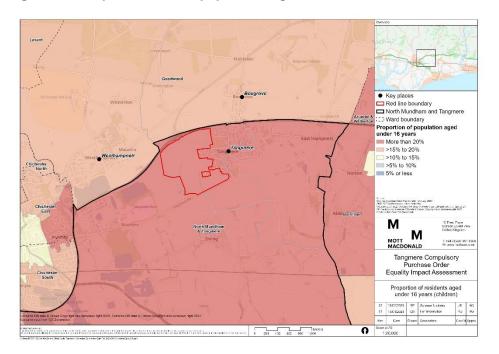
### **B.1** Tangmere Strategic Development Location demographic mapping

The maps below provide a wider, contextual demographic profile of the Site and its surrounding area.

#### B.2 Age

### B.2.1 Children aged 0-15

Figure 5.1: Proportion of total population aged 0-15

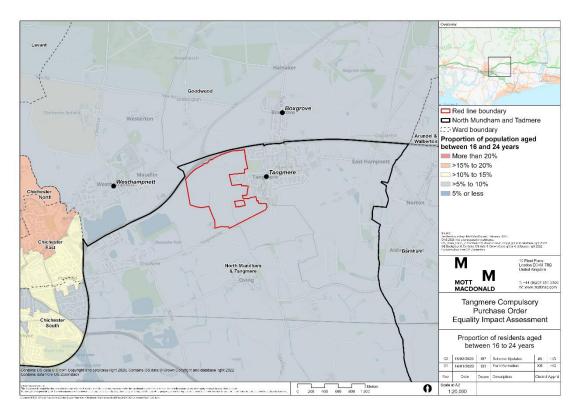


Source: Mott MacDonald, 2023

Figure 5.1 shows that the proportion of children aged under 16 within the RLB is the same as Tangmere at more than 20% of the total population. Tangmere has a higher proportion of this age group when compared to the surrounding area.

# B.2.2 Young people aged 16-24

Figure 5.2: Proportion of total population aged 16-24

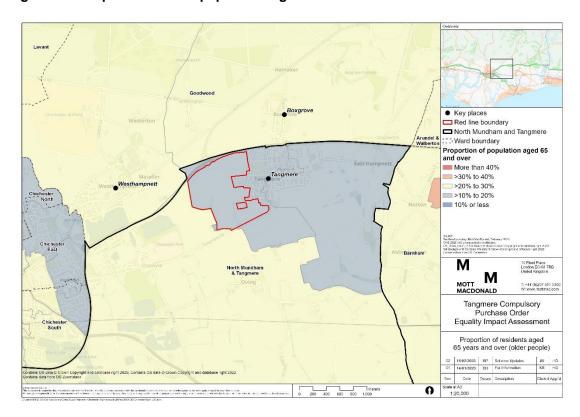


Source: Mott MacDonald, 2023

Figure 5.2 shows that the proportion of young people aged 16 to 24 within the RLB is between 5% and 10% of the total population. This is in line with the surrounding wards of Goodwood, Barnham and Arundel and Walberton..

# B.2.3 Older people aged 65 and over

Figure 5.3: Proportion of total population aged 65 and over

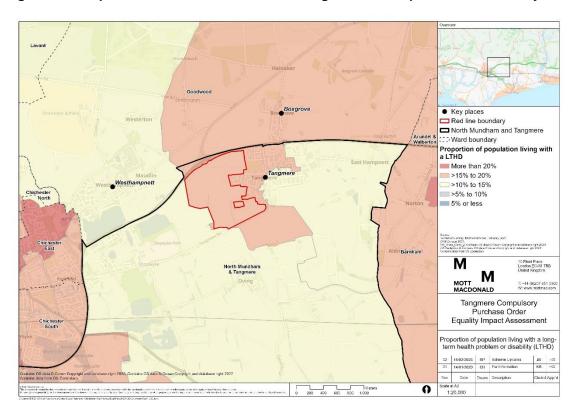


Source: Mott MacDonald, 2023

Figure 5.3 shows that the proportion of older people aged 65 and over within the RLB is between 10% and 20% of the total population. This is lower than the proportion across the wider North Mundham and Tangmere, Goodwood, Barham and Arundel and Walberton wards.

# **B.3** Disability

Figure 5.4: Proportion of total residents with a long-term health problem or disability

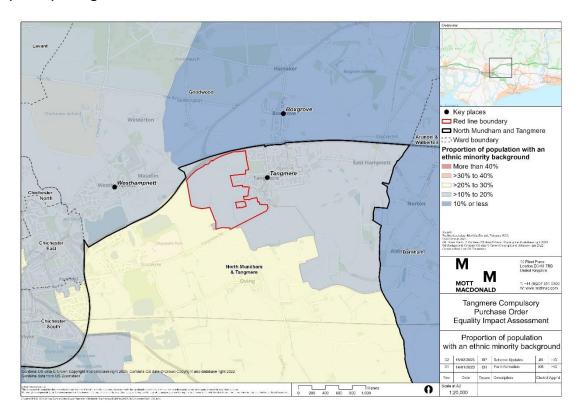


Source: Mott MacDonald, 2023

Figure 5.4 shows that the proportion of residents with a long-term health problem or disability is between 15% and 20% of the total population. This is in line with areas to the North and West of Tangmere, but is higher than the wider surrounding area within North Mundham and Tangmere ward

# **B.4** Race and ethnicity

Figure 5.5: Proportion of total residents who are from a Black, Asian or minority ethnic (BAME) background



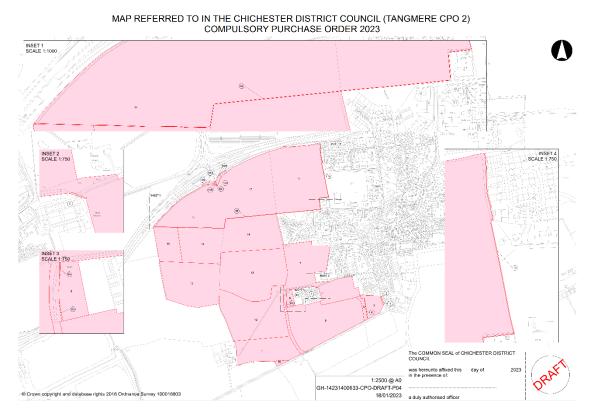
Source: Mott MacDonald, 2023

Figure 5.5 shows that the proportion of residents who are from an ethnic minority background is between 10% and 20%. This is lower than proportions in the wider North Mundham and Tangmere area, but higher than surrounding areas in Goodwood, Barnham and Arundel and Walberton..


# C. CPO 2 mapping

# C.1 Tangmere Strategic Development Location demographic mapping

The below map demonstrates the latest scheme boundary for CPO 2, including numbered plots of land.



Source: Chichester District Council, 2023



# CHICHESTER DISTRICT COUNCIL (TANGMERE) COMPULSORY PURCHASE ORDER (NO 2) 2023 ("Order")

#### **PUBLIC SECTOR EQUALITY DUTY**

Note: This document is to be read in conjunction with the Statement of Reasons for making the above Order and capitalised terms used in this document have the same meaning as defined within that Statement of Reasons.

The Equality Act 2010 provides a legal framework to protect the rights of individuals against unlawful discrimination and to advance equal opportunities for all. The Council is subject to the provisions of Section 149 of the Equality Act 2010, in particular Section 149(1) which provides sets out the Public Sector Equality Duty ("**PSED**") as follows:

- s.149(1) A public authority must, in the exercise of its functions, have due regard to the need to:-
  - (a) eliminate discrimination, harassment, victimisation and any other conduct that is prohibited by or under this Act;
  - (b) advance equality of opportunity between persons who share a relevant protected characteristic and persons who do not share it;
  - (c) foster good relations between persons who share a relevant protected characteristic and persons who do not share it.

The Guidance makes clear (at paragraph 6) that public sector authorities are bound by the PSED and must have due regard to it.

The Council has had regard to the PSED and the need to act make decisions and exercise its functions in accordance with it.

The Order follows the Chichester District Council (Tangmere) Compulsory Purchase Order 2020 ("CPO 1") which was confirmed on 11 November 2021. The purpose of the Order is to facilitate a scheme of development which is essentially the same scheme that was the subject of CPO1, but seeks to acquire a small additional area of further land to facilitate necessary highway works.

To assist the Council in this regard and inform the decision-making process relating to the making of the Order, the Council commissioned an Equalities Impact Assessment ("**EqIA**") from independent consultants, Mott MacDonald in connection with CPO1. The EqIA is dated 7 February 2020.

Since commissioning the EqIA, progress in making CPO1 was impacted by the COVID 19 pandemic and to take into account the unique impacts of the COVID 19 pandemic, the Council commissioned an addendum to the EqIA from Mott MacDonald, which was issued July 2020. The recommendations and actions of the CPO1 EqIA and Covid addendum have been implemented and continued to be implemented following the confirmation of CPO1 and its publication on 23 December 2021.

# APPENDIX F

In considering whether to make this second Order the Council commissioned a further addendum from Mott MacDonald dated February 2023 ("**EqIA Addenda**").

The Council has had regard to the EqIA and the EqIA Addenda, notably the conclusions, recommendations and action plans contained within each document.

The Council has put in place measures to implement the recommendations and actions that can be addressed prior to the making of the Order and will continue to do so following the making of the Order. Further, the Council notes that a number of the recommendations and actions relate to impacts yet to arise and the Council is mindful of the requirement to address these recommendations and actions as they do so.

Accordingly, the Council considers that, in seeking to make the Order and deliver the Scheme, it has had due regard to its PSED, the Guidance associated with it and the outcomes identified by the EqIA and the EqIA Addenda.

Director of Planning and the Environment

Andrew frut.

7 March 2023