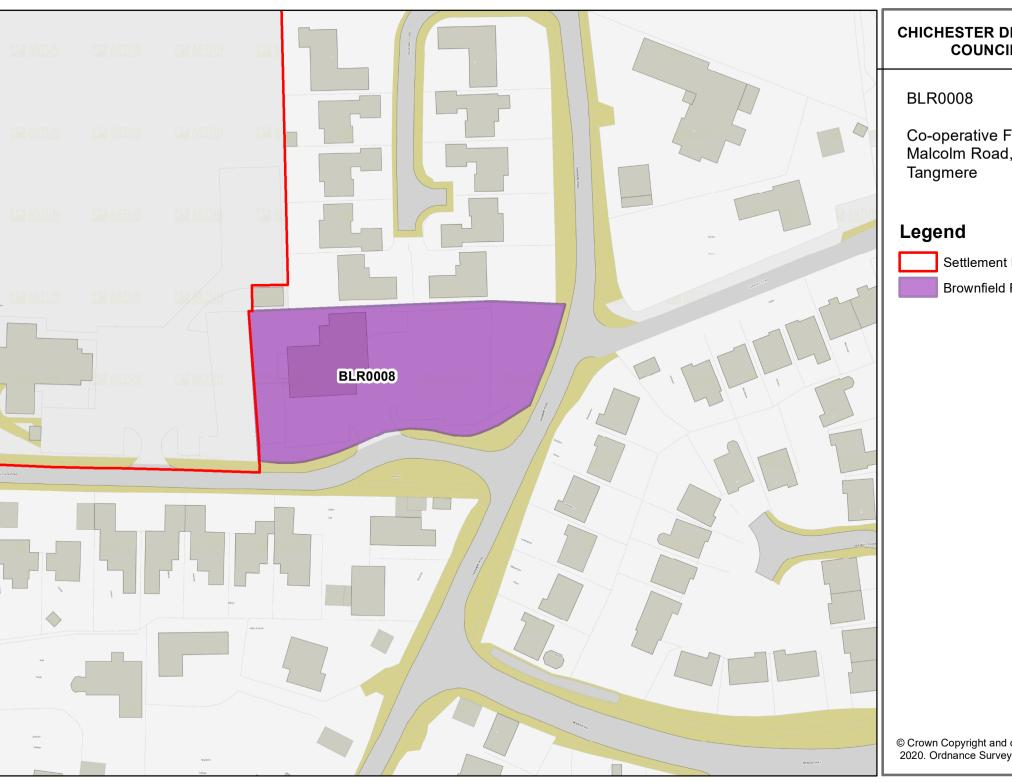
Annex 4 - Sites included in Part 1 of the Register 2023



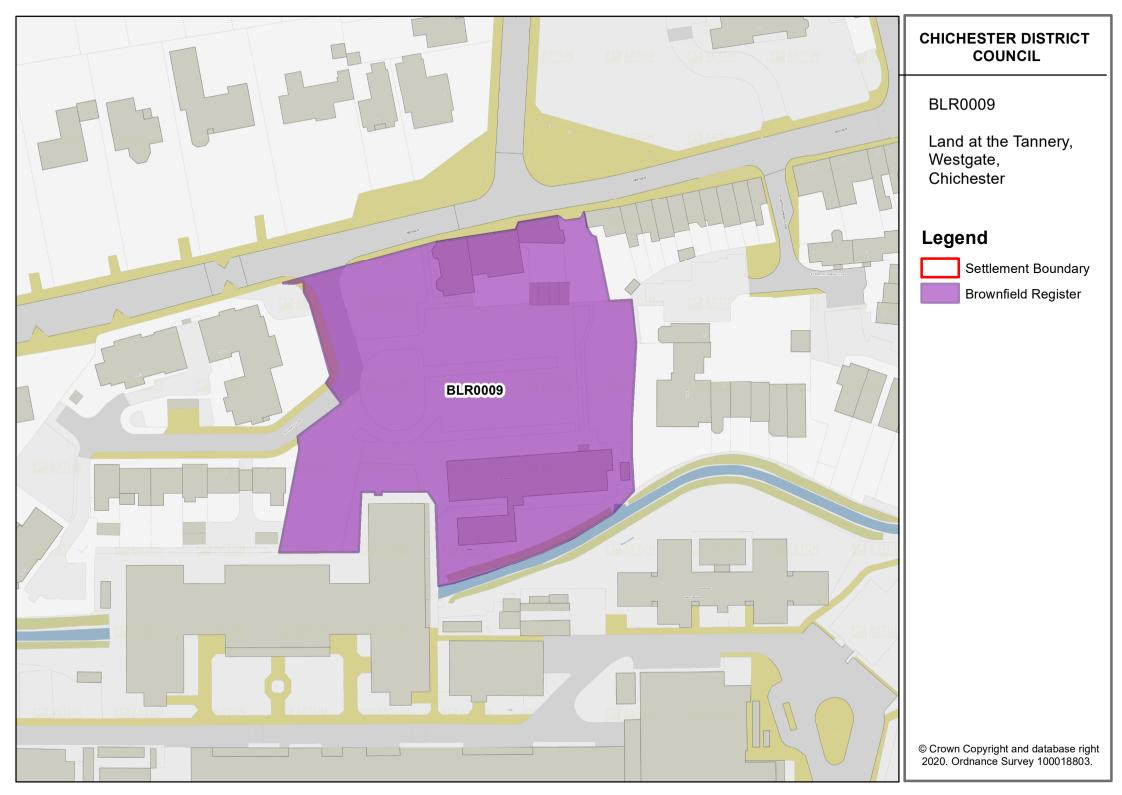
## CHICHESTER DISTRICT COUNCIL

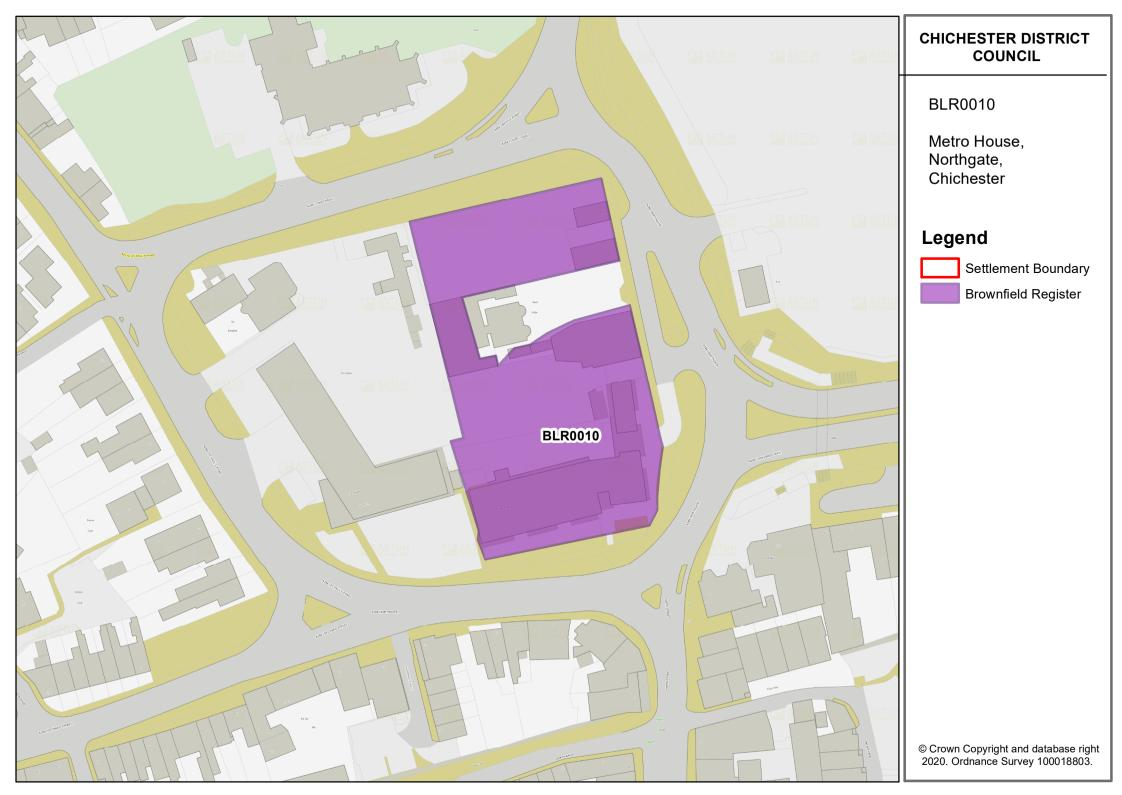
Co-operative Food, Malcolm Road,

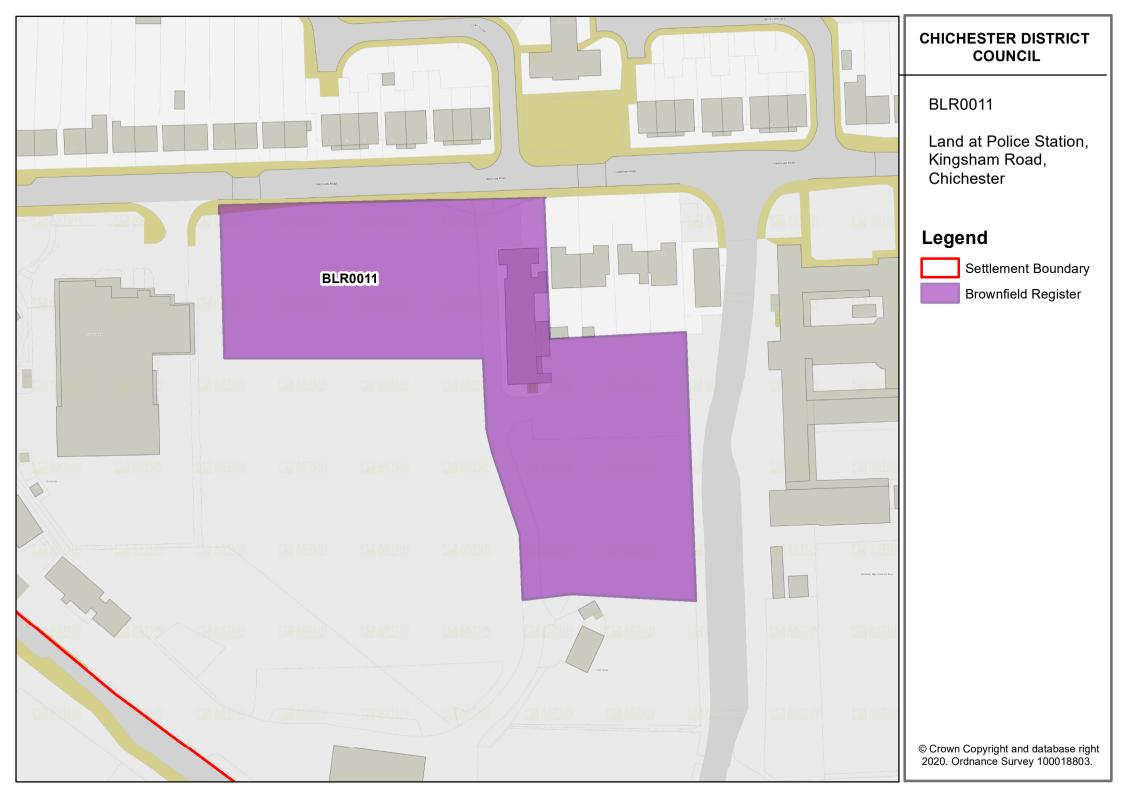
Settlement Boundary

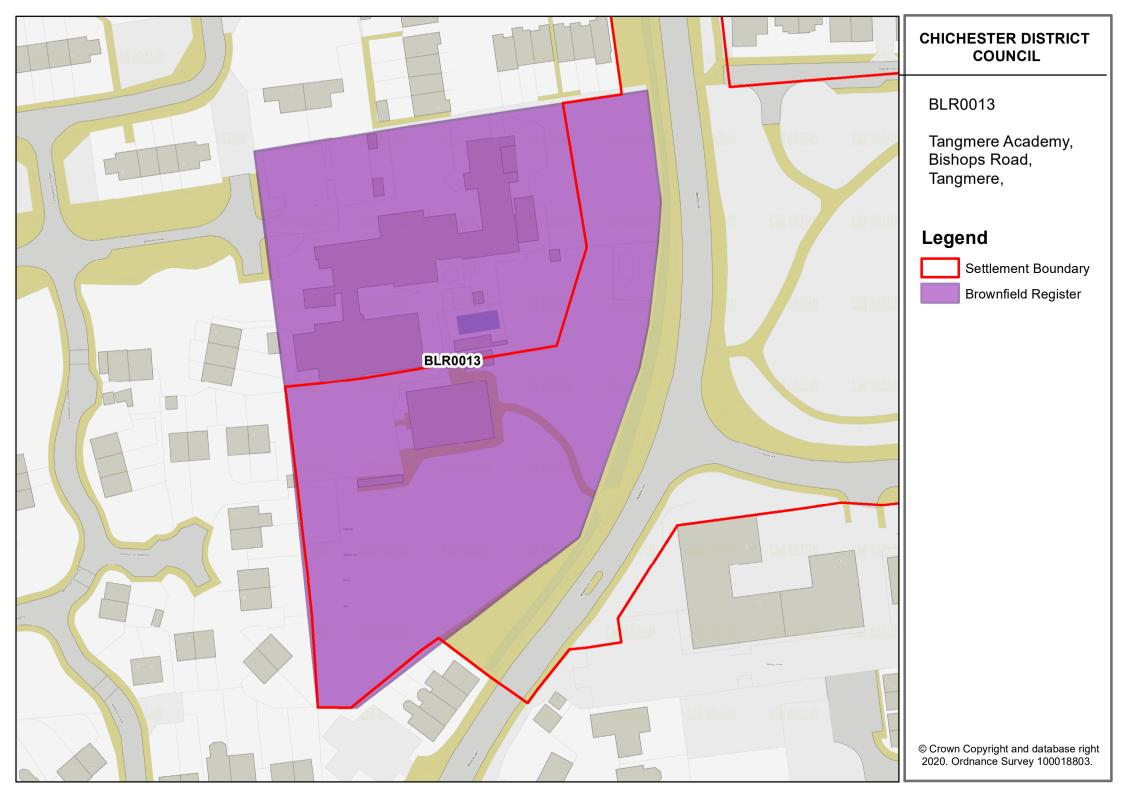
Brownfield Register

© Crown Copyright and database right 2020. Ordnance Survey 100018803.













Settlement Boundary



